RESEARCH ARTICLE 🔝



Decoding development: the AI frontier in policy crafting: A systematic review*

Sofiarti Dyah Anggunia ¹, Jesse Sowell ¹ and María Pérez-Ortiz ²

Corresponding author: Sofiarti Dyah Anggunia; Email: sofiarti.anggunia.22@ucl.ac.uk

Received: 21 June 2024; Revised: 02 December 2024; Accepted: 11 February 2025

Keywords: artificial intelligence; decision-making; development planning; machine learning; policy-making; planning policy; smart algorithms; sustainable development goals

Abstract

In today's world, smart algorithms—artificial intelligence (AI) and other intelligent systems—are pivotal for promoting the development agenda. They offer novel support for decision-making across policy planning domains, such as analysing poverty alleviation funds and predicting mortality rates. To comprehensively assess their efficacy and implications in policy formulation, this paper conducts a systematic review of 207 publications. The analysis underscores their integration within and across stages of the policy planning cycle: problem diagnosis and goal articulation; resource and constraint identification; design of alternative solutions; outcome projection; and evaluation. However, disparities exist in smart algorithm applications across stages, economic development levels, and Sustainable Development Goals (SDGs). While these algorithms predominantly focus on resource identification (29%) and contribute significantly to designing alternatives—such as long-term national energy policies—and projecting outcomes, including predicting multi-scenario land-use ecological security strategies, their application in evaluation remains limited (10%). Additionally, low-income nations have yet to fully harness AI's potential, while upper-middle-income countries effectively leverage it. Notably, smart algorithm applications for SDGs also exhibit unevenness, with more emphasis on SDG 11 than on SDG 5 and SDG 17. Our study identifies literature gaps. Firstly, despite theoretical shifts, a disparity persists between physical and socioeconomic/environmental planning applications. Secondly, there is limited attention to policy-making in development initiatives, which is critical for improving lives. Future research should prioritise developing adaptive planning systems using emerging powerful algorithms to address uncertainty and complex environments. Ensuring algorithmic transparency, human-centered approaches, and responsible AI are crucial for AI accountability, trust, and credibility.

Policy Significance Statement

This systematic review examines the role of smart algorithms in development policy-making, with a focus on planning. This study provides a comprehensive overview of AI and other intelligent techniques in planning policy, considering geographic distribution, planning environment, sustainable development goals, and the kinds of algorithms employed. This study is an empirical evaluation of the application of smart algorithms that can guide policymakers in evaluating how to integrate smart algorithms into their decision processes. Policymakers can thus use this article as a foundation to reap the benefits of AI techniques in various nations' contexts and to heighten awareness regarding the possible application of AI for development planning policy in the future.

[©] The Author(s), 2025. Published by Cambridge University Press. This is an Open Access article, distributed under the terms of the Creative Commons Attribution licence (http://creativecommons.org/licenses/by/4.0), which permits unrestricted re-use, distribution and reproduction, provided the original article is properly cited.



¹Department of Science, Technology, Engineering and Public Policy (STEaPP), UCL, London, UK

²Centre for Artificial Intelligence, Department of Computer Science, UCL, London, UK

¹ This research article was awarded Open Data badge for transparent practices (see the Data Availability Statement for details).

*This article was originally published with an incorrect funding statement. The error has been corrected, and the online HTML and PDF versions updated.

1. Introduction

e31-2

Contemporary approaches to development challenges such as poverty, climate change, pandemics, and global conflict are increasingly turning to data collection and analysis to address these complex challenges. Despite tremendous strides in tackling the development agenda in 2015, the United Nations Millennium Development Goals (MDGs) revealed significant disparities across regions and countries (UN, 2015). Aid programmes have fallen short in assisting poorer countries in achieving the MDGs' targets (Clemens et al., 2007). Additionally, according to M. Andrews' assessments of World Bank programmes, the failure rate of development policies is relatively high, ranging from 24% to 51%, depending on how success or failure is defined (2018). The literature has identified several impediments: lack of essential data and information (Streeten, 1976); too much system complexity across numerous institutions throughout different sectors (Streeten, 1976; Hudson et al., 2019; Patel, 2020); poor policy design (Hudson et al., 2019); a solution that does not prioritise prevention or long-term goals (Catanese and Steiss, 1970; Patel, 2020); and scarcity of financial and human resources (Streeten, 1976). To mitigate these impediments, policymakers across governments, non-governmental organisations (NGOs), local communities, the private sector, and global organisations are increasingly applying smart algorithms to support their decision-making processes. While making policy is a difficult endeavour (Thissen and Walker, 2013), this study identifies the role of recent smart algorithms in preventing or aggravating these kinds of failures.

ICT-based applications have been used widely in policy-making processes, particularly in decision support systems and data management. For instance, the Poverty Assessor software assists decision-makers in visualising the direct impacts of specific livelihood factors on poverty (Heffernan and Yu, 2010). An instance of e-participation applies social networks, gaming, and simulation to enhance public engagement in policy dynamics (Janssen and Helbig, 2018; Simonofski et al., 2021). Technology can assist policymakers, transforming the way policies are designed (Janssen and Helbig, 2018). These tools have also been utilised in decision-making for development planning purposes. Decision-support tools have been used to discover unusual patterns of illness prevalence and to identify public health risks (Wirjo et al., 2022), paving the way to preventative interventions (Berryhill et al., 2019) embedded in health planning strategy. Additionally, complex challenges such as forecasting and mapping poverty to effectively allocate resources for poverty alleviation development programmes (Hofer et al., 2020) illustrate the demand for more advanced decision-support technologies. In this regard, smart algorithms may offer the solutions.

In recent years, "AI for good" initiatives have emerged to foster new computational techniques in tackling societal problems (Aula and Bowles, 2023). Their implementation covers varied sectors, including climate change and environment (Kumar et al., 2023), healthcare (Ramezani et al., 2023), education (Fengchun et al., 2021), communication (Feriani and Hossain, 2021), energy (Anthopoulos and Kazantzi, 2022), agriculture (Kremmydas et al., 2018), disaster risk reduction (Espada et al., 2014), transport (Besinovic et al., 2022), economy (Goolsbee, 2018; Zheng et al., 2021), gender (Newstead et al., 2023), intelligent cities (Dong and Liu, 2023), and sustainability leadership (De Jong, 2020). In addition to these initiatives, there is a plethora of research and publications on using AI for policy-making in development (Milano et al., 2014; Valle-Cruz et al., 2020; Sinanan and McNamara, 2021; Margetts, 2022). Therefore, a comprehensive overview of the use of intelligent algorithms in development policy is deemed necessary. Key discoveries reveal the widespread use of smart algorithms at each stage of policymaking, including solution design, outcome projection, and evaluation mainly through prediction tasks (Adey Nigatu Mersha et al., 2018; Amer, 2013; Jiang, 2018; Pautasso et al., 2019; Souza et al., 2023; Xie et al., 2022). They also assist in problem analysis and resource identification using classification, detection, and optimisation tasks (Najjary et al., 2016; Ashcroft, 2022; Uwizera et al., 2022; Addas, 2023; Tafula et al., 2023). The utilisation of intelligent algorithms in these tasks significantly enhances performance, elevating accuracy, optimising planning procedures, and expediting output. Importantly, AI-based decision support systems introduce innovative approaches to development planning, greatly benefiting decision-makers and planners (Mubea et al., 2014; Alle et al., 2016; Ashcroft, 2022; Addas, 2023; AlKhereibi et al., 2023; Guariso et al., 2023).

This study performed a systematic literature review, following the PRISMA protocol, to describe and evaluate the application of smart algorithms across domains and stages of the policy planning cycle. More than 200 studies were examined to understand the extent to which smart algorithms have been used in development planning policy. The analysis highlights their utilisation within and across the major stages of the policy planning cycle, including problem diagnosis, resource identification, solution design, outcome projection, and evaluation. However, disparities exist in smart algorithm applications across different stages of the policy planning cycle, economic development levels, and Sustainable Development Goals (SDGs). Smart algorithms primarily focus on resource identification (29%) within the policy planning cycle, with fewer applications in evaluation (10%), while also significantly contributing to designing alternatives, such as long-term national energy policies, and projecting outcomes, including predicting multi-scenario land-use ecological security regulation strategies. Regarding economic development, low-income nations have yet to fully optimise smart algorithm applications, with a utilisation rate of 6.52%, whereas upper-middle-income countries are leveraging these algorithms significantly, with a utilisation rate of 58.15% to enhance their planning capabilities. The application of smart algorithms in pursuit of the SDGs is also uneven with the primary emphasis on the promotion of sustainable cities and communities (SDG 11), which accounts for 47.78% of the total cases. Contrariwise, SDG 5 (gender equality) and SDG 17 (partnerships for the goals) have the lowest representation, comprising <0.5% of the observed papers. This imbalance proportion might be attributed to the notion of policy-making in development planning, with the preponderance of physical planning cases accounting for 60.66% of the research area, followed by socio-economic planning (15.98%) and environmental planning (23.36%). In contrast, cases of the planning of development programmes are scarce, with only six cases out of 207 studies. Furthermore, a wide variety of smart algorithms—primarily used for prediction—are applied in policy planning.

One of the conceptual contributions of this study is using the stages of the planning policy cycle to systematically characterise where and how smart algorithms are applied to address complex development challenges. The next section provides an overview of development and planning policy theory and the role of smart algorithms in these processes. The subsequent part describes the systematic review methodology, with findings and discussion in the penultimate section. Finally, the last section summarises the results and provides suggestions for future study.

2. AI for policy-making in development planning

Scholars have introduced multiple theories of development and planning over the last decades¹. In the normative concept, Dale (2004) defines development as a desirable ongoing or intended process of change in a societal context for the benefit of the public. Sumner and Tribe (2008) broaden this definition by emphasising socio-economic factors that are not always associated with "positive" improvements but also impoverishment and inequality in the distribution of benefits (Kothari and Minogue, 2002). The recent concept of international development points out sustainable development by also including environmental aspects alongside society and economy pillars (Vinuesa et al., 2020) within the SDGs framework (UN, 2023). Subsequently, to achieve these goals and to ensure the benefits are delivered to the recipients equally, development programmes and initiatives shall be planned carefully and strategically (Dale, 2004).

Why plan? Alexander (1995) underlines the importance of planning in making decisions or developing policies. It is the ability to apply the tools of rationality in public policy (Thissen and Walker, 2013) by allowing several analytic steps such as problem analysis and goal articulation, resource and constraint identification, design of alternative solutions, outcome projection, and evaluation (Mack, 1971, cited in Alexander, 1995). Policy-making as a rational decision-making process (Thissen and Walker, 2013) in

¹ For an overview, Pieterse (2010) elaborates development studies from several perspectives, including classical political economy, industrialisation, colonial economics, development economics, modernisation, dependency theory, alternative development, human development, neoliberalism, post-development, and sustainable development.

development works is crucial since all development planning should be rational (Dale, 2004). The value of rationality in development refers to the value incorporated in the intended achievements of a planned development scheme as viewed by stakeholders. In other words, development planning is defined as the planning of any organised effort aimed at fostering development. It comprises a broad range of economic, social, and institutional thrusts at various societal levels ranging from local to global.

The overall purpose of strategic planning is to find the best possible fit between an intended action (mission, goals/objectives), capabilities (resources and organisational abilities), and its societal context (future and present opportunities, constraints, and threats) (Dale, 2004). On the one hand, mission or development goals must be achieved within specific periods. On the other hand, resources are not unlimited, and organisational capabilities differ across countries. Many nations today require assistance to carry out critical development initiatives due to insufficient resources and ineffective organisations (Zafarullah and Huque, 2021). As a result, making decisions in development planning is crucial in order to prioritise which activities best serve development goals.

However, making decisions in development planning is never easy (Thissen and Walker, 2013). Complexity and ambiguity abound (Alexander, 2020), particularly in long-term planning-decision problems (Catanese and Steiss, 1970). The policy-making process must also deal with uncertainty (Alexander, 1995; Thissen and Walker, 2013). Analysing uncertainty in policy-making is essential because ignoring it means ignoring the reality (Marchau et al., 2019) that might lead to unachievable goals. The other challenges are a lack of data and difficulty identifying key issues (Thissen and Walker, 2013; United Nations Department of Economic and Social Affairs, 2023). Without appropriate data and proper analysis, decisions may be made solely on intuition, judgment, and guesses. In addition, the policy processes may take a long time and sometimes generate regrettable results (Catanese and Steiss, 1970; Thissen and Walker, 2013). Crafting development plans, selecting priorities, and identifying uncertainty may be too complex for humans to navigate in a restricted time frame effectively. Smart algorithms, including AI and intelligent systems, could assist planners and policymakers in formulating development plans.

The term "artificial intelligence" has numerous interpretations according to different scholars. Drawing from earlier research, particularly in development studies, Bjola (2022) outlines the principles of AI as processing enormous amounts of data using advanced algorithms to simulate human reasoning and behaviour. Dwivedi et al. (2021) define AI as the capability of machines to perform specific tasks and human roles in particular workspaces and societies. Additionally, Goralski and Tan (2020) contend that machine intelligence with deep learning skills already solves cognitive problems related to human intelligence. Vinuesa et al. (2020) detail AI capabilities such as perception, decision-making, prediction, automatic knowledge extraction and pattern recognition, interactive communication, and logical reasoning.

Despite these varied definitions, the core concept of AI can be summarised as machines' ability to perform human tasks and roles (Goralski and Tan, 2020; Dwivedi et al., 2021), such as identification, classification, optimisation, and prediction, using specialised algorithms. Particularly from a global development perspective, AI shows significant promise for tackling complexity. For example, it supports public servants in managing intricate tasks and facilitates the delivery of more personalised and relevant services to citizens (Anshari et al., 2024). Within the SDG framework, AI also underscores essential aspects of development, including its multidimensional nature and the interconnected relationships between various indicators (Guerrero et al., 2023).

Looking beyond the term "AI," intelligent systems encompass a wide range of computing techniques, knowledge-based systems, and their hybrids that simulate real intelligence to solve complex problems more effectively (Hopgood, 2016). These systems often rely on data-driven approaches and interactive visualisations, which are essential for advancing complex methods (Ward et al., 2010; Kumari et al., 2024). Other smart techniques, such as scenario modeling, recommender systems, simulation intelligence, and adaptive systems, are particularly significant in planning disciplines (Higgins and Duane, 2008; Batas Bjelić and Rajaković, 2015; Alle et al., 2016; Anthony Jnr, 2021). To reflect the broad scope of these techniques and their applications, this study adopts the term "smart algorithms" to describe this

comprehensive range of methods. The term itself does not have a clear, widely agreed-upon point of introduction in the literature, but the concept emerged as part of the broader development of algorithms and intelligent system, including machine learning (Jansen, 2018), web intelligence (Shroff, 2015), scenario modelling (Chernov et al., 2023), decision support systems (Guerlain et al., 2000), simulation intelligence (Stoffer et al., 2009; Rauf et al., 2020), data-driven approaches (Sun et al., 2022), and visualisation systems (Ward et al., 2010).

Given its capabilities, smart algorithms, including AI, have emerged as a top-priority technology to assist policy-making in the development works (Wirjo et al., 2022). Certain countries, namely Australia, France, Italy, and Singapore, govern AI strategies in multiple sectors (Moniz et al., 2023), whilst the UK government integrates AI into all fields (Beswick and Krier, 2020; Seddon, 2023; Stacey, 2023; Aldane, 2024). These techniques have been viewed as tools that can transform development theory and practice by exploring how data and algorithms could generate insights to identify, study, and manage development challenges (Bjola, 2022). From the lens of rational problem-solving in development planning (Alexander, 1995), smart algorithms may offer the ability to analyse development problems (Najjary et al., 2016; Addas, 2023), to examine and optimise resource allocation (Uwizera et al., 2022; Tafula et al., 2023), to design alternative solutions (Amer, 2013; Souza et al., 2023), to predict the likely outcomes of these alternatives (Jiang, 2018; Xie et al., 2022), and to evaluate development plan (Adey Nigatu Mersha et al., 2018; Pautasso et al., 2019). Hence, the contribution of smart algorithms to development planning policy must be thoroughly explored. An in-depth knowledge of the where, when, and how intelligent algorithms perform best under specific circumstances could support the application of these methods in real-world policy-making.

3. Materials and Methods

As an interdisciplinary study that combines social science and computer science, this article applies a systematic review to produce a scientific summary of the evidence in a given field (Petticrew, 2006). This approach emphasises structured, transparent, objective, methodical, standardised, and reproducible methods (Booth, 2016). The study follows the Preferred Reporting Items for Systematic Reviews and Meta-Analyses (PRISMA) protocol to ensure the review methods and findings are sufficiently described (Haddaway et al., 2022). The PRISMA guidelines outline key stages for conducting systematic reviews and meta-analyses, including protocol development, comprehensive search strategies, study selection based on clear criteria, data extraction, and risk of bias assessment (Liberati et al., 2009; Higgins et al., 2011; Moher et al., 2015). This method has been previously employed in studies on AI and public policy (Valle-Cruz et al., 2024) and the exploration of the negative impacts of AI in government (Valle-Cruz et al., 2024).

This review utilises three criteria of eligibility for inclusion and exclusion. Firstly, as this study aims to provide a broad picture of smart algorithm applications in development planning policy, all research must clearly define smart algorithms that specifically address subjects of development planning. Secondly, any study design and methodology, such as quantitative, qualitative, mixed-method, other literature reviews, case studies, case reports, perspectives, and position papers, are included in this study. Finally, this study includes all peer-reviewed articles, chapters, and conference papers from databases with permitted records in English. Although inclusion and exclusion criteria are often mutually exclusive (Boland et al., 2017), it is necessary to sharpen the details of exclusion criteria to prevent the results from ambiguous questions and scope. This review's search results exclude studies that do not employ or have a clear implementation of smart algorithms in their study. It also excludes research on AI planning, such as robot route planning and model planning. A study with an unclear planning background in the context of development is removed, for example, production planning, manufacturing planning, and individual planning. Finally, research on development planning outside of the public domain is withdrawn.

Furthermore, the search query for existing work focused on four major themes: smart algorithms, policy, development, and planning. It was used to identify articles published between January 2013 and July 2023 across four databases: ProQuest, Scopus, Web of Science, and the ACM Digital Library, with an

English language filter applied. The search was conducted in August 2023, and keywords were targeted in article titles, abstracts, and subject headings.

The initial database search yielded a total of 693 published articles. Reference management software automatically identified two articles as retracted, and 257 records were eliminated due to duplication. The abstracts of 434 papers were screened, yielding 148 reports that should be eliminated based on inclusion and exclusion criteria. Only 227 studies could be assessed for eligibility via full-text screening, although 286 papers were sought for retrieval. Subsequently, 20 studies must be excluded from the review for several reasons, including the following: four studies do not apply or have a clear implementation of smart algorithms, three articles discuss the planning in AI algorithms, 11 reports have unclear planning backgrounds in the development context, and two papers fail to meet the public domain development planning criteria. Finally, our review consisted of just 207 studies. The PRISMA diagram is provided in Supplementary File 1.

To ensure the robustness of the methods used, as well as the validity and reliability of this study (Salvador-Oliván et al., 2019; Shaheen et al., 2023), an objective and reproducible approach for generating and testing search strategies was implemented. The R package litsearchr was employed for this purpose. This approach leverages text mining and keyword co-occurrence networks to identify the key terms most relevant to the review, resulting in a more objective, data-driven query formulation (Grames et al., 2019). A set of terms was generated and tested against the results of the naïve search, as well as against included and important titles serving as a gold standard. The results demonstrated that 82.83% of the original results appeared in the generated query, 75.47% of the included papers were retrieved, and all important titles were successfully identified by the generated query. Furthermore, a comparison of the terms between the naïve search and the generated query revealed an 83.24% similarity, as determined by string dissimilarity analysis (van der Loo, 2014).

4. Findings and discussion

Based on the collected abstracts, a text analysis identified "development," "planning," and "sustainable" as the most frequent words, highlighting a focus on development, growth, and sustainability. In planning, "urban," "land," and "environmental" are prominent, reflecting current trends. "Model(s)" often appears with "machine learning," "scenarios," "spatial," and "system," indicating their role in supporting various methods. Information management is also crucial for future policy and decision-making. Figure 1 shows word clouds from the abstracts, providing a brief overview of the findings. These will be explored further in the following sections.

4.1. Geography of smart algorithms in development planning

The scope of development planning supported by smart algorithms, as identified in this study, is broad and multifaceted. Nearly half of the cases focus on local development contexts, including provinces, districts, cities, and rural areas. While 42 publications examine these techniques at the national level, only 21 explore their application in international development planning and six address regional contexts. In terms of topological areas, 37 studies investigated the use of smart algorithms in specific geographical features, such as mountains, basins, or watersheds. In contrast, only one study focuses on smaller entities, such as universities.

Based on their geographical scope, research on smart algorithms for development planning can be categorised into global, regional, and national scales. Globally, 21 articles do not confine their analyses to specific countries or regions. These studies commonly highlight data-driven approaches, particularly emphasising the availability of data and advanced computational methods in domains such as economic forecasting, urban planning, healthcare management, sustainable development, and decision-making. Several studies focus on specific development planning topics, including urban planning (Hanoon et al., 2022; Koumetio Tekouabou et al., 2022; Son et al., 2023), land use planning (Gaur and Singh, 2023), and physical planning (Wang et al., 2022), while others propose new frameworks (Cui et al., 2013; Fan et al.,

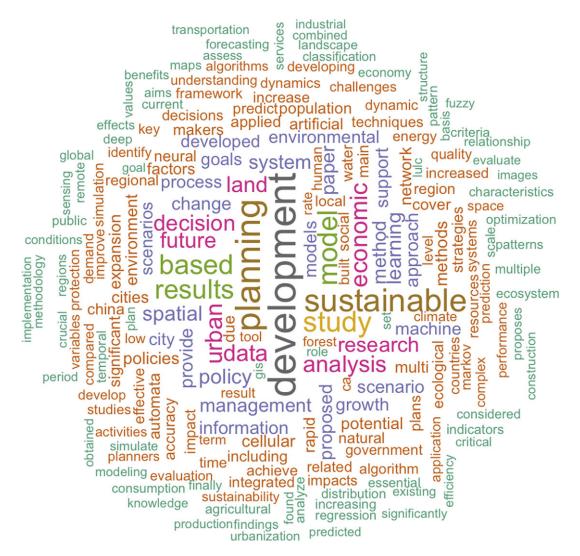


Figure 1. Word cloud of abstracts highlighting key themes and trends.

2015; Alle et al., 2016; Allen et al., 2017; Mallick, 2021; Nutkiewicz, 2021), algorithms, methods, and models (Vermeulen, 2018; Hinova et al., 2020; Faisal et al., 2021; Moghimi and Beheshtinia, 2021; Hatcha, 2022; Olowolaju and Livani, 2022; Ozdemir et al., 2022; Zheng et al., 2023). Additionally, some papers explore specific fields, such as marine development (Lubchenco et al., 2016) and healthcare planning (Elavarasan et al., 2021), using case studies from various countries.

At the regional level, six studies focus on development planning within specific areas, such as Europe (Dastour and Hassan, 2023; Razghonov et al., 2023), the Western Balkans (Knez et al., 2022), OECD countries (Ashcroft, 2022), Sub-Saharan Africa (Cintas et al., 2021), and the Eastern Caribbean (Spalding et al., 2023). At the national scale, China emerges as the most studied country, with 73 publications. Other notable case study locations include India (11 studies), Iran (9 studies), Mexico (5 studies), and Thailand (5 studies).

The distribution of research on smart algorithms in development planning varies significantly across continents. North America accounts for 10 studies, primarily focused on Central and Northern America. South America contributes five studies, mainly from Brazil, Colombia, Ecuador, and Guyana. The majority of research (124 publications) is centred on Asia, with notable contributions from Eastern Asia

(74), Southern Asia (26), Western Asia (10), and South-Eastern Asia (13). Oceania is represented by just two studies, from Australia and Papua New Guinea. In Europe, 23 studies explore the use of smart algorithms in development planning, spanning Western, Eastern, Northern, and Southern regions. Africa contributes 20 studies, primarily focusing on policy planning, with no representation from Middle Africa. Overall, the geographical distribution of studies reveals significant imbalances. Only one-fifth of nations (54 out of 257) have been analysed for the application of smart algorithms in development planning policies. Figure 2 illustrates the distribution of studies by continent, subregion, and nation.

When examining the proportion of total scientific articles, although Asia accounts for the largest absolute number of scientific publications in the field, it ranks second to Africa in terms of percentage of total publications. Africa contributed 20 articles out of 1,078,893 total publications (0.00185%) during 2013–2023 period, followed by South America, which accounted for 0.00044% of publications in the field. Europe, Oceania, and North America fell into the lower half of the distribution, with proportions below 0.0002%. From an economic perspective, the highest proportions of articles out of total scientific articles were observed in low-income and lower-middle-income countries, such as Papua New Guinea, Togo, Mozambique, Benin, and Rwanda, all of which exceeded 0.01%. In contrast, high-income countries recorded the lowest percentages. This trend may reflect a focus on development-related research in low- and middle-income regions, while high-income countries, being more established, allocate less attention to such areas (Eyben et al., 2004; McGregor et al., 2014; El-Ali et al., 2022). For detailed information, see Supplementary file 4.

Despite the relatively high proportion of research in low-income countries compared to their total scientific articles, the absolute number of studies in this area remains very limited (only eight). More research is still needed to determine whether these techniques support or hinder development planning processes (Vinuesa et al., 2020). Additionally, as seen in the proportions of the articles, upper-middle-income countries lead research on the use of smart algorithms in development planning. Similarly, BRIC countries, as emerging economies, are maximising their potential by employing these techniques for decision-making in development planning (Figure 3). This suggests that both upper-middle-income and emerging economies are leveraging smart algorithms to enhance their planning capabilities effectively.

4.2. What SDGs is it developed for?

The global development agenda is now guided by the SDGs, a framework designed to address both social and economic development challenges alongside environmental issues (Vinuesa et al., 2020). The SDGs

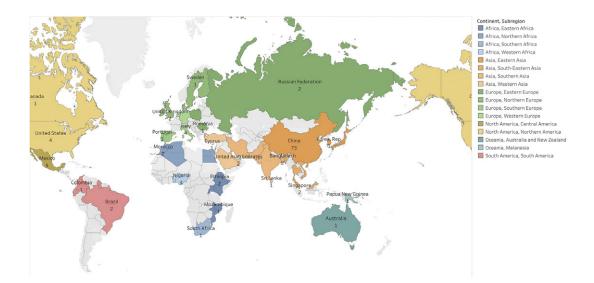


Figure 2. Country map of AI for development planning policy research distribution.




Figure 3. Classification of works on smart algorithms for development planning policy by economy and income group.

include 17 objectives and 169 targets, which aim to be achieved by 2030. Among the most pressing goals are eliminating poverty and hunger and combating climate change (United Nations Department of Economic and Social Affairs, 2023). However, progress has been slow. Since the global indicator framework was introduced in 2017 (UN, 2023), over 50% of the SDG targets remain off track (United Nations Department of Economic and Social Affairs, 2023). Unexpected challenges, such as pandemics, climate crises, and conflicts, have disrupted progress. To overcome these hurdles, countries need effective and adaptive plans to meet both national and SDG targets. Smart algorithms offer significant potential to help stakeholders design such plans. This review analyses 207 studies to explore how smart algorithms can assist planners and policymakers in achieving development goals.

Mapping the articles to the 17 SDGs, approximately 47.78% of the studies underpin the goal of sustainable cities and communities (SDG 11), while just over 18.23% contribute to the life on land goal (SDG 15). The affordable and clean energy goal (SDG 7) and the decent work and economic growth goal (SDG 8) are addressed by 12.32% and 11.33% of the papers, respectively, with the remainder supporting other goals (Figure 4). Each study may focus on achieving specific goals, whether single or multiple objectives. However, only a few papers comprehensively address all SDGs. These primarily discuss frameworks, models, or methods for aligning SDGs with national development plans at different stages of planning (Alle et al., 2016; Allen et al., 2017; Galsurkar et al., 2018), budgeting (Guariso et al., 2023), or evaluation (Fan et al., 2015). This coverage spans not only country contexts but also regional (Ashcroft, 2022) and urban settings (Koumetio Tekouabou et al., 2022).

As the most development goal studied, SDG 11 focuses on urban planning. Smart algorithms have been used to identify, predict, classify, and optimise many aspects of living in big cities. Although most of them discuss physical and environmental planning, the socio-economic subject seems to be a new emerging topic in urban planning. Several studies have applied these techniques to assess socioeconomic factors, including *Wang et al.* (2022), who highlight the socio-economic status (SES) of urban neighborhoods; Slave et al. (2023), who explores public opinion in urban planning; and a number of scholars who examine urban growth and population dynamics (Moghadam and Helbich, 2013; Mubea et al., 2014; Thitawadee and Yoshihisa, 2018; Can and Doratl, 2021; Mallick et al., 2021; Zhuang et al., 2021; Jimenez et al., 2022). Furthermore, several research incorporates ecological, socioeconomic, and political issues

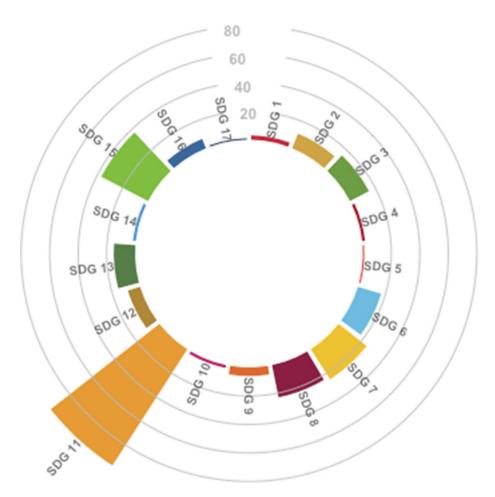


Figure 4. Classification of works on smart algorithms for Sustainable Development Planning, based on the SDGs they tackle.

(Liu et al., 2019; Botequilha-Leito and Daz-Varela, 2020; Yang et al., 2023), which may provide a more holistic approach to assisting urban planners in better planning for cities.

Apart from being discussed in the specific context of urban planning, the environment subject has also been examined in much broader areas which encompass clean water and sanitation (SDG 6), affordable and clean energy (SDG 7), climate action (SDG 13), life below water (SDG 14), and life on land (SDG 15). It ranges from using AI in forestry to marine, energy, and tourism. It also covers many topologies, including plateau, basin, lake, rural area, river, watershed, and mountain.

Although the use of smart algorithms for development planning encompasses all SDGs, some goals receive less attention, such as gender equality (SDG 5) and partnerships for the goals (SDG 17). This uneven focus across SDGs may reflect the suitability of specific goals—such as peace, justice, and strong institutions (SDG 16) and partnerships for the goals (SDG 17)—for international policy interventions (Blind, 2020) rather than direct applications of smart algorithms. However, this does not imply that these goals are less significant. Instead, it underscores the need for enhanced efforts and innovative strategies to integrate smart algorithms into planning and decision-making processes for these areas.

The disproportionate distribution of research on these techniques is also evident in the subjects covered by the studies. Topics such as mining, industry, disaster management, gender and child welfare, water, migration, poverty, education, and marine resources are addressed in fewer than three papers per subject.

In contrast, smart algorithms are already widely applied in more popular fields, including the environment, economy, energy, transportation, and health. Figure 5 shows that smart algorithms for planning are used massively in some sectors but are less studied in other fields.

4.3. In what domains are smart algorithms being applied?

As discussed in the previous section, the most prominent application of smart algorithms in policy-making is for urban planning, aligning with SDG 11. This includes town and city planning, referenced in more than 80 studies. Although urban planning and development theory has evolved from a focus on physical planning to incorporating socio-economic and environmental dimensions (Friedmann, 1987; Alexander, 1995), the use of smart algorithms in development planning remains predominantly centred on physical planning. Sectoral-functional analysis reveals that physical planning accounts for 60.66% of the research, followed by socio-economic planning at 23.36% and environmental planning at 15.98%.

Additionally, related terms frequently mentioned in the studies include land use planning, energy planning, environmental planning, water planning, transportation planning, and economic planning. In contrast, fewer studies address topics such as local planning, government planning, industrial planning, pre-hazard planning, waste planning, and poverty planning.

Figure 6 illustrates that most planning terms used in the literature are related to sectoral-functional planning, often referred to as substantive planning (Alexander, 1995). Furthermore, terms describing the levels of authority or governance, such as national, regional, and local planning, are also frequently mentioned. These categories of substantive and level-based planning may overlap, either with each other or within themselves. For example, Mashaba-Munghemezulu et al. (2021) apply SVM and Xgboost algorithms to estimate maize farm outputs within the context of local agricultural planning; Omarzadeh

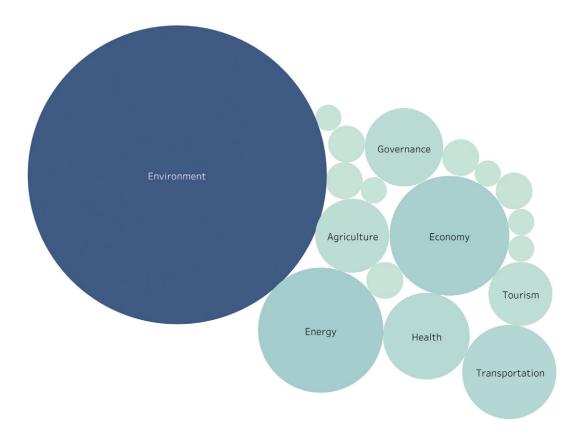


Figure 5. Classification of works on AI for development planning based on subjects.

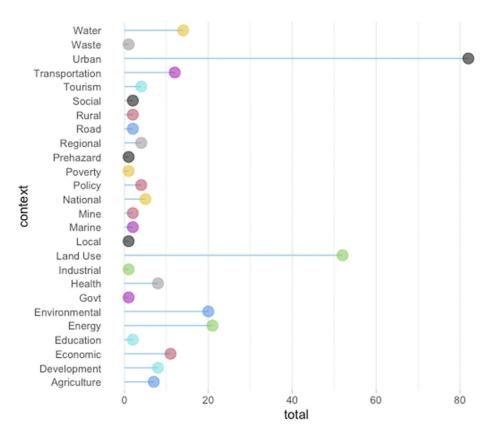


Figure 6. Planning context in AI for development policy.

et al. (2022) utilize GIS-based ecotourism sustainability assessments to support regional tourism planning in West Azerbaijan; and Oyedotun and Moonsammy (2021) focus on waste planning at the national level. These diverse planning categories contribute to the evolving body of planning theory, particularly in the context of development planning.

4.4. What smart algorithms are most used?

This study examines smart algorithms used in existing literature. There are 153 specific algorithms identified in the studies, with more than half of them being machine learning (ML) derivatives. The remaining categories include intelligence agents, evolutionary computation, biologically inspired and hybrid models, mathematical models, data-driven approaches, scenario modelling, complex adaptive systems, and other algorithms such as spatial, quantitative, and qualitative modelling. Each main algorithm consists of a wide range of variations. The results suggest that AI-based techniques such as machine learning, artificial neural networks, cellular automata-Markov, fuzzy logic, and deep learning are the most utilised in development planning policies. Other non-AI techniques, such as statistical methods and scenario analysis, are also prominent. Furthermore, the combination of those methods is also common.

Moreover, as its main feature is learning from examples (Russell and Norvig, 2016), several approaches are used in ML for policy-making in development planning. The first approach is statistical machine learning with regression as its standard method. Each regression has a specific use depending on the type of parameters, values, or variables, such as autoregressive integrated moving average (ARIMA) regression that works best with adequate time series data (Adeyinka and Muhajarine, 2020), or geographically weighted regression (GWR) that is suitable for analysing social sensing, remote sensing, and crowdsource data (Shi et al., 2019). The subsequent ML method is an artificial neural network (ANN).

Inspired by how the neurons work (Russell and Norvig, 2016), ANN is a very well-known AI algorithm with the most varied derivatives, including multi-layer perceptrons (MLP), back-propagation (BP), feed-forward (FF), levenberg-marquardt training algorithm (LMTA), transfer learning, self-organising map (SOM), and Deep Learning (DL). Delving further into DL, convolutional neural network (CNN), recurrent neural network (RNN), residual network (Resnet-N), and the new emerging generative adversarial network (GAN) are several powerful algorithms mostly used not only for policy-making in development planning but also in other fields (Koumetio Tekouabou et al., 2022). The following popular learning algorithm is the ensemble method, which can improve the prediction models by converting weak learners to strong learners with any given learning algorithm (Shaier, 2022), as well as to lessen many redundant features and over-fitting problems (Addas, 2023). The rest of the ML algorithms used in this field range from instance-based algorithms to regularisation, as well as from the classical decision tree (DT) to algorithms with particular tasks and subfields, for example, explainable artificial intelligence (XAI), natural language processing (NLP) and deep reinforcement learning (DRL) (Figure 7).

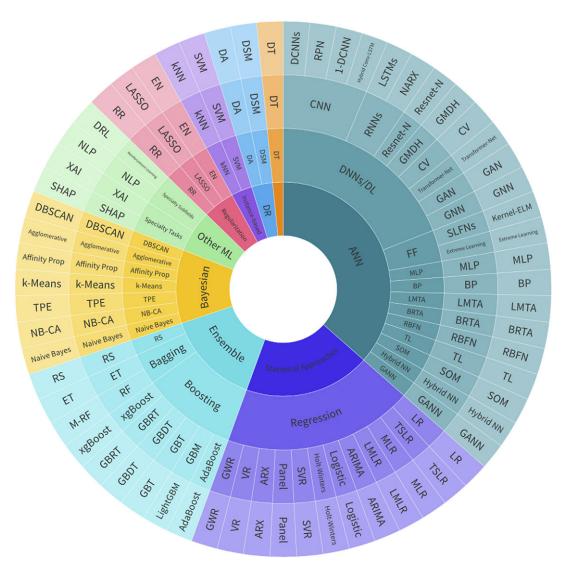


Figure 7. Machine learning derivatives in development planning.

Furthermore, case studies show that a combination of algorithms has been applied to boost the model's capability to predict, classify, or optimise. For example, Jimenez-Lopez et al. (2021) employ a convolutional long short-term memory (LSTM) hybrid model (CNN-LSTM) to help farmers decide on irrigation planning. In the energy sector, Hinova et al. (2020) point out some common algorithms, including the combination of statistical and regression, ANN with statistical methods, and hybrid neural networks. The combination of genetic algorithms and ANN (GANN) has been applied in economic forecasting by Gao et al. (2022). Wang et al. (2022) introduce the use of an integrated logistic multicriteria evaluation (MCE) cellular automata (CA) Markov (logistic-MCE-CA-Markov) model to evaluate and predict the changes in land use land cover to support local decision-makers. Although most of the results of these integrated techniques produce better prediction (Jimenez-Lopez et al., 2021; Gao et al., 2022; Wang et al., 2022) or forecasting effectiveness (Hinova et al., 2020), the combined algorithms should be chosen carefully to minimise its shortcomings, including algorithmic biases or errors in adjustment process for the model factors and parameters (Wang et al., 2022), among others.

Generally, the distribution of algorithms can be analysed through their geographical spread, alignment with SDGs, and potential changes in their patterns over time. Figure 8a illustrates that the popularity of machine learning is evident across almost all continents, except for Africa. Biologically inspired and hybrid models, such as genetic algorithms (GA), are more popular in Africa. These models are also the second most popular algorithms in Asia, with 41% of cases utilising them. Machine learning algorithms are further prevalent in global or regional contexts, categorised here as other continents. In terms of SDGs, as expected, machine learning dominates most cases across nearly all SDGs, except for SDG 13—Climate Action, and SDG 15—Life on Land (Figure 8c). In the context of combating climate change and its impacts, scenario modelling is particularly prominent. For example, it is used to support ecosystem services-based spatial planning for climate change adaptation (Onur and Tezer, 2015), configure carbon

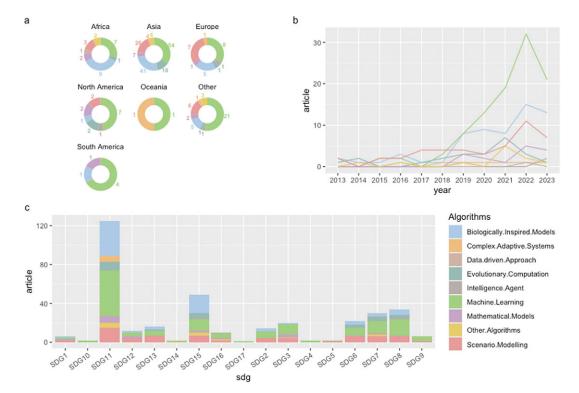


Figure 8. Distribution of algorithms by continent, year of publication, and SDGs (Note: "Other" in subfigure (a) refers to cases in global or regional contexts, not limited to specific countries or regions within particular countries).

emissions (Raungratanaamporn et al., 2022), mitigate climate change (Sandi et al., 2022), and assess the dynamics of urban vulnerability to climate change (Jurgilevich et al., 2021). Meanwhile, biologically inspired and hybrid models are most commonly employed to protect, restore, and promote the sustainable use of terrestrial ecosystems. Lastly, analysing patterns over the period from 2013 to 2023 reveals an increasing trend in the use of algorithms such as machine learning, biologically inspired models, scenario modelling, intelligent agents, and mathematical models. In contrast, approaches like evolutionary computation, data-driven methods, and other algorithms show a declining trend, while the utilisation of complex adaptive systems has remained steady throughout this period.

In terms of data sources, the studies employ both traditional and non-traditional data sources. Traditional data sources, such as population census and administration data (Lio, 2022), are used in land use land cover (LULC) change modelling for urban development (Gaur and Singh, 2023). Surveys and official records, among other traditional data sources (Blazquez and Domenech, 2018), have also been utilised to support electricity access planning by using monthly electricity billing reports from 1994 to 2020 (Boubakar et al., 2022). Adeyinka and Muhajarine (2020) also employ national historical datasets to predict mortality rates for health planning in Nigeria.

The growing use of big data for socioeconomic analysis has increased the allure of unconventional data sources (Weber et al., 2021). For instance, Li et al. (2022) utilise social media data to determine urban vitality and affecting factors. Geetha et al. (2019) employ sensors and the Internet of Things (IoT) to help manage crops in Indian agriculture. Exploring the use of more diverse data sources is worth considering, especially in the age of crowdsourcing and IoT. However, non-traditional data is intended to augment traditional data rather than replace it (Lio, 2022). Using both kinds of data sources may provide better results, as Yang et al. (2022) research explores the use of multidimensional poverty data, including government statistical yearbook, light satellite imagery data, and moderate-resolution imaging spectroradiometer.

4.5. How are smart algorithms implemented in policy-making processes?

While Valle-Cruz et al. (2020) assess the use of AI in the broader four-stage policy cycle (Birkland, 2016), this study focuses on the policy cycle in development planning. The decision-making process in planning theory is often referred to as rational problem-solving (Alexander, 1995; Dale, 2004; Thissen and Walker, 2013). This process comprises several stages: diagnosing the problem and defining objectives and goals; analysing the environment and identifying available resources and constraints; designing alternative solutions, strategies, and actions; predicting the likely outcomes of these alternatives; and evaluating them against the goal (Mack, 1971, cited in Alexander, 1995) (Figure 9). In practice, smart algorithms have been increasingly utilised to support these steps.



Figure 9. Rational problem-solving in policy planning.

The first phase of decision-making in the planning cycle involves two essential tasks: problem diagnosis and goal articulation. Regarding the former, Addas (2023) employs machine learning techniques to detect environmental consequences caused by unplanned land use and land cover (LULC) shifts from agricultural farms to residential zones. Satellite imagery is used to map urban heat island (UHI) phenomena in a dry, hot desert area in Jeddah, Saudi Arabia. One key finding of this research is a dramatic increase in high UHI values, with 80% of the area exhibiting very high levels. This result underscores the need for governments, city planners, political actors, and particularly private developers responsible for residential construction to address these environmental challenges (Addas, 2023). Additionally, correlations between environmental parameters could lead to the development of new tools or algorithms that are more effective, accurate, and immediate in analysing environmental problems. This also raises awareness of data availability issues, which often hinder policy analysts from addressing such developmental challenges (Streeten, 1976; Thissen and Walker, 2013). Another example of utilising intelligent algorithms for problem diagnosis is provided by Najjary et al. (2016), who address the adverse effects of deprivation and inequality within the cities of Fars Province, Iran. As Kothari and Minogue (2002) argue, instead of focusing solely on successful development stories, it is critical to recognise the persistent and growing challenges of deprivation and inequality in the development context. Najjary et al. (2016) employ a hybrid fuzzy-clustering method to analyse and quantify the degree of deprivation in cities across various domains, including education, culture, welfare, health, economics, transportation, housing, and services. This flexible and adaptable approach provides policymakers with both quantitative and qualitative insights, facilitating informed planning for sustainable development and identifying specific development challenges unique to each region.

The latter task in the first stage of policy planning involves formulating indicators of achievement. To address this, Ashcroft (2022) examines the interrelationships among the 17 UN SDGs in OECD countries, selecting targets for each goal based on the most commonly used indicators. Various methods are applied, including regression, multivariate random forest, ANN, and RNN. Despite challenges related to data availability, the study successfully maps interactions among SDG targets. The findings suggest that governments can use these interactions to formulate and prioritise development objectives. Additionally, identifying the most interconnected development indicators can aid in the selection process when defining planning policy goals (Dale, 2004). However, further research is needed to explore these relationships in other countries or regions, as SDG connections may vary significantly between contexts. Yang et al. (2022) also emphasise the importance of multidimensional development policies, particularly concerning the goal of poverty eradication.

The second step in policy-making for development planning involves analysing the environment, which includes identifying potential resources to support initiatives and recognising constraints that may hinder policy implementation. Understanding the current situation is crucial for uncovering resources before enacting policies. Uwizera et al. (2022) address this need by employing deep learning techniques to classify and assess the distribution of various economic zones in East Africa. Instead of relying on traditional methods like surveys or questionnaires, they utilise satellite imagery data, achieving 98% accuracy in detecting five economic zones: Commercial, Industrial, High-Residential, Middle-Residential, and Low-Residential areas. This data can inform policymakers in implementing spatially targeted policies based on economic development zones (Barbieri et al., 2020; Grover et al., 2022). In addition to identifying resources, recognising constraints is equally critical. Tafula et al. (2023) examine barriers to rural electrification through microgrid and off-grid solar projects, applying GIS, Boolean Logic, Fuzzy Logic, and Analytic Hierarchy Process Multicriteria Decision-Making methods. Their study identifies factors influencing the selection of optimal locations for power generation in remote areas, including climatological, orographical, technical, social, and institutional criteria. The findings reveal that approximately 49% of the total study area is initially suitable for off-grid solar photovoltaic microgrid projects, with suitability levels ranging from low (4%) to highly suitable (13%). However, over 50% of the area falls into unfeasible or restricted zones, mainly due to conservation regulations, protected areas, or high-risk zones prone to flooding and cyclones. Identifying these constraints reduces uncertainty, enhances flexibility in site selection, and strengthens the indicators for decentralised rural electrification initiatives.

The third stage of policy planning involves designing alternative solutions, strategies, and actions. Amer (2013) provides a case study illustrating this process, focusing on the development of a technology roadmap for Pakistan's energy sector. Using an integrated Fuzzy Cognitive Map (FCM) model, four scenarios were established. For each scenario, the most critical barriers and challenges were identified, and targeted actions were proposed to overcome these obstacles and achieve the roadmap's objectives. This multi-scenario roadmap offers key stakeholders—government, the wind industry, regulators, and electricity distribution firms—a structured framework to anticipate necessary actions in response to potential future developments. Similarly, Souza et al. (2023) explore alternative futures using an ANN-based LULC dynamics model. Six predictive scenarios were developed within three socioeconomic frameworks and two territorial intervention actions, derived from agricultural and environmental guidelines outlined in public policies such as the Santa Catarina State Development Plan 2030 and the Chapecó Ecological Corridor Management Plan. These scenarios also incorporated climate projections and socioeconomic indicators. Each predictive scenario was visualised as a future LULC trends map, illustrating the outcomes of policy interventions. This process transitions seamlessly into the next stage of the policy planning cycle: predicting outcome alternatives.

In the fourth stage of policy planning, Xie et al. (2022) utilise cellular automata (CA) algorithms to construct multi-scenario land-use ecological security patterns (LUESP) aimed at balancing urban expansion, food security, and ecological security. Three scenarios were developed in Xingguo County, China, offering land-use regulation strategies that satisfy the region's ecological, agricultural, and economic demands. While all scenarios met these objectives, the spatial allocation varied. Based on simulations, the scenarios ranked in order of effectiveness as follows: bottom-line security (BS), satisfactory security (SS), and ideal security (IS). These findings enable policymakers to adopt regulation strategies aligned with regional development priorities. Rather than predicting outcomes based on policy options, Jiang (2018) set specific environmental targets before identifying strategies to achieve them. A scenario analysis was conducted to explore pathways for limiting global temperature increases to below 2 °C and 1.5 °C. In the 2 °C scenario, renewable energy would constitute 48% of total power generation, coal-fired power would be reduced to 17%, and nuclear energy capacity would expand to 430 GW, contributing 28% of total power by 2050. The 1.5 °C scenario necessitates even greater reductions in emissions, with renewable and nuclear energy accounting for 80% of total power generation, and coalfired and natural gas-fired power limited to just 5.3% and 7.1%, respectively. These precise predictions provide development stakeholders with a framework to plan energy projects and policies that align with global environmental targets.

Lastly, Adey Nigatu Mersha et al. (2018) exemplify the final stage of policy-making in the planning process by evaluating the impacts of planned irrigation expansion and water demand management strategies in Ethiopia. Using the Water Evaluation and Planning System (WEAP) model, they assess various "what if" scenarios informed by policies, strategies, and development plans, effectively bridging the gap between water management policies and practical implementation. The study underscores the necessity of organised, multi-objective, and multi-sectoral planning tailored to specific regional and national contexts, while also highlighting the value of qualitative information in policy formulation and monitoring. In contrast to post-implementation evaluation, Pautasso et al. (2019) integrate evaluation within the planning process through ex-ante policy assessment. Their study employs System Dynamics (SD) methodologies and scenario analysis to examine the impacts of electric vehicle (EV) diffusion. A key finding is the identification of critical environmental, social, and economic factors influencing the success of EV policies. By leveraging SD ex-ante evaluation, policymakers can identify significant variables driving EV adoption, trace causal relationships, and anticipate the outcomes of planned policy adjustments. Table 1 provides a summary of the case studies corresponding to each stage of the policy planning process.

Prediction unsurprisingly emerges as the most prevalent AI task in development planning, aligning with the core focus of decision-making and planning on forecasting future outcomes (Petropoulos et al., 2022). Approximately 61% of studies employ intelligent algorithms for tasks such as prediction, projection, simulation, or estimation. Beyond prediction, these techniques are also utilised for identifying,

Table 1. Case studies in policy planning stages

Planning stage	Substage	Case study	AI task
1. Problem analysis and goal articulation	1a. Problem diagnosis	ML to detect environmental negative consequences caused by un-planned LULC changes (Addas, 2023).	Identification
		Fuzzy logic to mitigate the adverse effects of deprivation and inequality (Najjary et al., 2016).	Identification
	1b. Goal identification	Random forest and ANN are used to analyse interrelationships between 17 goals of UN SDGs in OECD countries (Ashcroft, 2022).	Identification
2. Resource and constraint identification	2a. Resource recognition	Deep learning techniques to classify and assess the distribution of various economic areas in East Africa (Uwizera et al., 2022).	Classification
	2b. Constraint detection	Fuzzy Logic and AHP to examine constraints of the microgrid and off-grid solar projects to enhance rural electrification (Tafula et al., 2023).	Optimisation
3. Design of alternative solutions		Fuzzy Cognitive Map model to design four scenarios in a technology roadmap of national energy policies (Amer, 2013).	Prediction
		ANN-based LULC dynamics model to define predictive scenarios and predict the future trends of each action (Souza et al., 2023).	Prediction
4. Outcome projection		CA to simulate constructing multi-scenario land-use ecological security regulation strategies (Xie et al., 2022).	Prediction
		Scenario analysis to predict the global target of temperature increases below 1.5C and 2C (Jiang, 2018).	Prediction
5. Evaluation		Scenario analysis to evaluate the impacts of Integrated Water Resource Management (IWRM) policies (Adey Nigatu Mersha et al., 2018).	Prediction
		System Dynamics of Complex Adaptive Systems together with Scenario Analysis is used to conduct ex-ante evaluation in the diffusion of electric vehicle policies (Pautasso et al., 2019).	Prediction

exploring, analysing, and extracting information or knowledge (21%), classification or clustering (8%), and optimisation (10%). The application of smart algorithms across these diverse tasks has demonstrated substantial performance improvements (Awad and Zaid-Alkelani, 2019; Almusalami et al., 2022), including increased accuracy (Adeyinka and Muhajarine, 2020; Akay, 2022; AlDousari et al., 2023), enhanced planning effectiveness (Alban et al., 2022; Alem and Kumar, 2022; Auwalu Faisal Koko et al., 2020), and faster, more efficient outputs (Jimenez et al., 2022; Kaczorek and Jacyna, 2022). Most importantly, AI-driven decision support systems introduce innovative methodologies to development planning, significantly aiding decision-makers and planners in achieving their objectives (Mubea et al., 2014; Alle et al., 2016; Ashcroft, 2022; Addas, 2023; AlKhereibi et al., 2023; Guariso et al., 2023).

While smart algorithms offer significant benefits, some technical limitations are identified across different stages of policy-making in development planning. For example, during problem analysis and

goal articulation, machine learning models often face limitations due to context dependency. Country-specific factors and data availability frequently pose substantial obstacles to developing reliable AI models (Ashcroft, 2022). Similarly, despite their high accuracy, deep learning and fuzzy logic techniques may misclassify zoning plans during the resource and constraint identification phase, underscoring the critical need for more precise data at this stage (Uwizera et al., 2022). In the subsequent phase, designing alternative solutions, limitations such as data bias and context specificity affect fuzzy cognitive map-based scenarios (Amer, 2013). Limitations such as data quality issues, missing data, the absence of certain needed data types, and a limited range of variables pose challenges, particularly in the fourth phase of outcome projection (Auwalu Faisal Koko et al., 2020; Chen et al., 2013; Huang et al., 2023; W. Li et al., 2023). Lastly, in the evaluation stage, Kaczmarek et al. (2022) found that inflectional languages, such as Polish, present greater challenges for NLP processing compared to English, for which numerous well-developed machine-learning models are available. Additionally, Pautasso et al. (2019) acknowledge that the assumption in their model—that the incentive mechanism and the market share of new battery electric vehicles remain constant over time—may need to be reconsidered, highlighting a potential limitation in its current application.

Additionally, a range of real-world challenges can also complicate the implementation of smart algorithms in development planning. Key barriers include privacy and security concerns arising from the extensive data required and issues of trust (Valle-Cruz et al., 2020; Holzinger et al., 2021; Andrews et al., 2022); ethical and social equity issues, as algorithms risk perpetuating existing biases (Valle-Cruz et al., 2020; Andrews et al., 2022; Engin, 2024); problems with standardisation and the digital divide (Valle-Cruz et al., 2020); and regulatory and policy gaps, as legislation often lags behind technological advancements (Iqbal and Biller-Andorno, 2022) or results in over-regulation (Andreessen, 2023). These factors underscore the need for a thoughtful, adaptable approach to harness the full potential of AI in this field.

Anticipating change is a fundamental aspect of decision-making, particularly when addressing future-oriented challenges (Marchau et al., 2019). Planning must account for not only rare events such as natural disasters, financial crises, or pandemics but also enduring issues like climate change, urban development, resource demands, and energy transitions, often characterised as "deep uncertainty" (Marchau et al., 2019). In policy-making, uncertainty refers to limited knowledge about events, shaped by subjective factors such as policymakers' satisfaction with available information and their underlying values and perspectives (Thissen and Walker, 2013). This concept is distinct from risk; as Daníelsson (2022) explains, citing Professor Frank Knight, risk can be quantified, whereas uncertainty pertains to outcomes that cannot be mathematically defined. This study focuses exclusively on cases that explicitly address uncertainty.

Despite its critical role, uncertainty is often underemphasised in development planning. While 20 studies explicitly examine uncertainty, 58 merely mention it without integrating its theoretical framework, and the majority overlook it altogether. Incorporating uncertainty into planning processes is crucial for enhancing the success of development initiatives (Andrews, 2018), particularly in forecasting future scenarios (Petropoulos et al., 2022). Exploring complex adaptive systems (Pautasso et al., 2019) and employing advanced smart algorithms, such as generative adversarial networks, present promising strategies for addressing these challenges (Koumetio Tekouabou et al., 2022).

4.6. How can smart algorithms enhance the success rate of development initiatives?

The success of any action or initiative to improve people's lives begins with formulating and designing programme plans. This review examines six primary papers that elaborate on the development programme during the planning process. These six articles primarily focus on the planning process, budget allocation, and a broader perspective on city planning, including physical or urban planning and socio-economic and environmental planning. The authors of the articles highlight varied development contexts, such as global development from an SDG perspective (Alle et al., 2016; Allen et al., 2017; Guariso et al., 2023), national development planning (Fernandez-Cortez et al., 2020; Valle-Cruz et al., 2020), and urban

planning (Koumetio Tekouabou et al., 2022). They also explore the relationship between SDGs and national plans (Alle et al., 2016; Allen et al., 2017), as well as development planning at the city level, which aligns with the SDGs framework. City-level planning encompasses numerous aspects of development, including population, infrastructure, socio-economic factors, land use, climate, waste management, and pollution (Koumetio Tekouabou et al., 2022).

The algorithms used to support decision-making in development planning range from scenario modelling to AI-based methods. Scenario analysis has been employed to formulate national SDG planning by identifying the best fit within the policy planning cycle and selecting the most suitable alternatives given specific policy priorities (Allen et al., 2017). Among AI approaches, machine learning algorithms—both classical and neural network-based—are the most commonly applied. These methods have been used to analyse elements of city planning by leveraging various urban data sources, including sensor data, survey data, and combinations of the two (Koumetio Tekouabou et al., 2022). In addition to ML, NLP and genetic algorithms have been utilised to identify, classify, and optimise national budget allocations (Fernandez-Cortez et al., 2020; Valle-Cruz et al., 2020). Regarding budget allocation, Guariso et al. (2023) investigate the potential impacts of public expenditure on achieving SDGs by assessing the effectiveness of three types of smart algorithms: regression analysis, machine learning techniques, and agent-based computing.

In addition to analysing the use of smart algorithms for programme planning, two studies propose frameworks to assist planners and decision-makers in formulating development plans. Allen et al. (2017) suggest an iterative framework for national scenario modelling to support SDG planning. Their framework comprises five steps: (1) developing a country profile by describing existing conditions based on variables and SDG indicators, (2) identifying national targets to determine a list of priority sectors aligned with the 17 SDGs and 169 targets, (3) shortlisting sectoral priorities, (4) selecting specific targets and indicators, and (5) translating goals and targets into analysable variables. In contrast, focusing on public expenditure for SDGs, Guariso et al. (2023) propose a framework called Policy Priority Inference (PPI). This dynamic model incorporates a political-economy factor, representing the relationship between a central authority allocating resources and public servants implementing government programmes. PPI uses iteration to learn the optimal efficiency rate for resource allocation by the central authority.

However, implementing such initiatives, including smart algorithms in development planning, poses several challenges. Key obstacles identified in this study include hardware capabilities, algorithm selection, data availability, and time consumption. In urban planning, machine learning applications are complex and require significant computational power and energy to operate (Koumetio Tekouabou et al., 2022). Furthermore, the choice of algorithms can either enhance or hinder the process. Koumetio Tekouabou et al. (2022) observe that many emerging deep-learning model architectures need substantial training on urban data. They highlight challenges in selecting appropriate models for specific types of data and urban applications, partly due to the uneven distribution of scientific studies across different regions. Similarly, Valle-Cruz et al. (2020) note that acquiring high-quality data that AI can automatically exploit is not always feasible, leading to issues in developing accurate models. They also highlight that processing times for some simulations remain long, as current technology cannot yet provide real-time or near-instant responses.

Despite these advancements, the existing literature on this topic has several limitations. First, it tends to overlook technology-rich, bottom-up models that are sector-specific and lack system-level feedback to broader socioeconomic and environmental variables (Alle et al., 2016). Second, current modelling approaches explicitly focus on specific goals and systems, limiting their ability to examine detailed interrelationships within the economy-society-environment nexus, which is critical for achieving the SDGs (Allen et al., 2017). Third, there is a lack of comprehensive scenario-modelling exercises capable of analysing all SDGs within a single analytical framework. Analysts must balance the inherent need for system-based approaches with decision-makers' demands for actionable outcomes. Finally, political and environmental aspects are often excluded from these studies, which limits their applicability and robustness (Fernandez-Cortez et al., 2020).

5. Conclusions and future study

Smart algorithms have been extensively applied across numerous sectors, including development studies, planning theories, and practice. They are widely used in various planning contexts, particularly substantive planning domains such as agriculture, education, energy, waste, land use, and environmental planning. Urban planning emerges as the most frequently discussed context in the existing literature. Although the focus of development and planning theory has shifted towards socio-economic and environmental planning, physical planning remains predominant in practical applications. While many studies address sectoral planning, relatively few focus on development programme planning. The studies analysed encompass all SDGs, with a particular emphasis on supporting sustainable cities and communities (SDG 11). However, a more equitable focus across global objectives is needed, especially for SDGs 5 (gender equality) and 17 (partnerships for the goals). Furthermore, a significant geographical disparity exists, with limited research conducted in less developed or low-income nations. This gap highlights the need for more research to adapt smart algorithm implementation to diverse regional characteristics and technological capacities.

From a technical perspective, policy-making in development planning utilises a diverse range of advanced algorithms. Nine major techniques are identified in the literature: machine learning, intelligent agents, evolutionary computation, biologically inspired and hybrid models, mathematical models, data-driven approaches, scenario modelling, complex adaptive systems, and other algorithms. The most frequently employed techniques include AI-based methods such as machine learning, ANNs, cellular automata-Markov models, fuzzy logic, deep learning, statistical methods, and scenario analysis. Combining these methods can enhance predictive accuracy but requires careful selection to mitigate potential issues, such as model parameterisation errors and data incompatibilities. The integration of diverse data sources, particularly with the rise of crowdsourcing and the Internet of Things, offers promising avenues for future exploration.

In the policy planning process, smart algorithms have been applied at various stages, including problem diagnosis, goal articulation, resource and constraint identification, alternative design, outcome projection, and evaluation. Predictive modelling is a key application, as planning and decisionmaking inherently involve forecasting. However, addressing uncertainty is critical to improving development initiatives aimed at enhancing quality of life. Few studies specifically explore the use of smart algorithms in development programme planning. Those that do examine areas such as aligning SDGs with national planning, city-level development, policy prioritisation, national scenario modelling, optimising budget allocations, and assessing the impacts of public expenditure on SDGs. Despite these advancements, significant challenges persist, including limited hardware capacity, algorithm selection, data availability, and time-intensive computations. The existing literature also reveals significant gaps: it often excludes technology-rich, bottom-up models that lack integration with broader socioeconomic and environmental systems. Current models tend to focus narrowly on specific goals, hindering the exploration of interconnections within the economy-society-environment system, which is essential for achieving the SDGs. Additionally, scenario modelling exercises rarely address all SDGs within a unified framework, requiring a balance between comprehensive system-based approaches and decision-makers' need for actionable insights. Political and environmental factors are also often neglected, limiting the holistic analysis required for sustainable development planning.

Building on these studies, future research should focus on reducing computational complexity, increasing algorithmic transparency, diversifying model offerings, and generating more comprehensive datasets with varied variables. Integrating new elements into the urban planning process is essential to address the evolving challenges of modern cities. While most algorithms identified thus far are relatively simple, newer, more complex algorithms are emerging, necessitating further investigation into their applications, impacts, risks, and ethical considerations. Finally, in-depth research on AI stipulations in policy-making, particularly regarding ethical AI and transparency issues, is crucial to ensure responsible and effective implementation.

Supplementary material. The supplementary material for this article can be found at http://doi.org/10.1017/dap.2025.10.

Data availability statement. The list of papers and collected data is available in the following open repository: https://doi.org/10.5522/04/27692952.v3.

Acknowledgements. The authors would like to express their sincere gratitude to the editors and anonymous reviewers for their careful reading of this manuscript and helpful comments and suggestions.

Author contribution. Conceptualisation: Sofiarti Dyah Anggunia, Jesse Sowell, and María Pérez-Ortiz Methodology: Sofiarti Dyah Anggunia and Jesse Sowell Data curation: Sofiarti Dyah Anggunia Formal analysis: Sofiarti Dyah Anggunia, Jesse Sowell, and María Pérez-Ortiz Supervision: Jesse Sowell and María Pérez-Ortiz Validation: Jesse Sowell and María Pérez-Ortiz Visualisation: Sofiarti Dyah Anggunia Writing original draft: Sofiarti Dyah Anggunia Writing review and editing: Sofiarti Dyah Anggunia, Jesse Sowell, and María Pérez-Ortiz. All authors approved the final submitted draft.

Funding statement. Anggunia acknowledges funding support from the Indonesia Endowment Fund for Education (Lembaga Pengelola Dana Pendidikan Republik Indonesia/LPDP RI) under grant number KEP.1296/LPDP/LPDP.3/2022.

Competing interest. The authors declare no conflict of interest.

References

- Addas A (2023) Machine learning techniques to map the impact of urban heat island: Investigating the city of Jeddah. *Land 12*(6), 1159. https://doi.org/10.3390/land12061159.
- Adeyinka DA and Muhajarine N (2020) Time series prediction of under-five mortality rates for Nigeria: Comparative analysis of artificial neural networks, holt-winters exponential smoothing and autoregressive integrated moving average models. BMC Medical Research Methodology 20, 1–11. https://doi.org/10.1186/s12874-020-01159-9.
- **Akay H** (2022) Towards linking the sustainable development goals and a novel-proposed snow avalanche susceptibility mapping. *Water Resources Management* 36(15), 6205–6222. https://doi.org/10.1007/s11269-022-03350-7.
- Alban A, Blaettchen P, de Vries H and Van Wassenhove LN (2022) Resource allocation with sigmoidal demands: Mobile healthcare units and service adoption [place: Linthicum Publisher: Institute for Operations Research and the management sciences]. *Manufacturing & Service Operations Management 24*(6), 2944. https://doi.org/10.1287/msom.2021.1020.
- Aldane, J (2024). Al key to 'transform productivity' of the civil service, says oliver dowden. Available at https://www.globalgovernmentforum.com/uks-deputy-prime-minister-says-ai-key-to-transformproductivity-of-the-civil-service/ (accessed 22 January 2024).
- AlDousari A, Kafy A, Saha M, Fattah M, Bakshi A and Rahaman Z (2023) Summertime microscale assessment and prediction of urban thermal comfort zone using remote-sensing techniques for Kuwait. *Earth Systems and Environment* 7(2), 435–456. https://doi.org/10.1007/s41748-023-00340-6.
- Alem A and Kumar S (2022) Transfer learning models for land cover and land use classification in remote sensing image. *Applied Artificial Intelligence* 36(1), 1304–1322. https://doi.org/10.1080/08839514.2021.2014192.
- Alexander E (2020). Complexity, institutions and institutional design. In *Handbook on Planning and Complexity: Research Handbooks in Plan.* (pp. 19–34). Edward Elgar Publishing Ltd. https://doi.org/10.4337/9781786439185.00007
- **Alexander ER** (1995) *Approaches to Planning: Introducing Current Planning Theories, Concepts and Issues*, 2nd. Philadelphia: Gordon and Breach Science Publishers.
- AlKhereibi AH, Wakjira TG, Kucukvar M and Onat NC (2023) Predictive machine learning algorithms for metro ridership based on urban land use policies in support of transit-oriented development. Sustainability 15(2), 1718. https://doi.org/10.3390/ su15021718.
- Alle, C, Metternicht G and Wiedmann T (2016). National Pathways to the sustainable development goals (SDGs): Acomparative review of scenario modelling tools. Environmental Science and Policy, 66, 199–207. https://doi.org/10.1016/j.envsci.2016.09.008
- Allen C, Metternicht G and Wiedmann T (2017). An iterative framework for national scenario modelling for the sustainable development goals (SDGs). Sustainable Development, 25(5), 372–385. https://doi.org/10.1002/sd.1662
- Almusalami A, Habuza T, Singh H and Zaki N (2022). AffordAD: A user friendly tool for estimating housing affordability in abu dhabi. Proceedings of the Annual Undergraduate Research Conference "ICT Resilient Sustain. Infrastruct.," URC. https://doi.org/10.1109/URC58160.2022.10054228
- Amer M (2013). Extending technology roadmap through fuzzy cognitive map-based scenarios: The case of the wind energy sector of Pakistan. https://doi.org/10.15760/etd.999
- Andreessen M (2023). Why AI Will Save the World. Available at https://a16z.com/ai-will-savethe-world/ (14 November 2024)
 Andrews C, Cooke K, Gomez A, Hurtado P, Sanchez T, Shah S and Wright N (2022) AI in planning: Opportunities and challenges and how to prepare. APA White Paper, 1–40.
- Andrews M (2018). Public policy failure: How often? and what is failure, anyway? Available at https://www.hks.harvard.edu/centers/cid/publications/faculty-working-papers/public-policy-failure (accessed 1 December 2023)

- Anshari M, Hamdan M, Ahmad N and Ali E (2024) Public service delivery, artificial intelligence and the sustainable development goals: Trends, evidence and complexities. *Journal of Science and Technology Policy Management* 16(10), 163–181, https://doi.org/10.1108/JSTPM-07-2023-0123.
- Anthony Jnr B (2021) A case-based reasoning recommender system for sustainable smart city development. AI & SOCIETY 36(1), 159–183. https://doi.org/10.1007/s00146-020-00984-2.
- Anthopoulos L and Kazantzi V (2022) Urban energy efficiency assessment models from an AI and big data perspective: Tools for policy makers. Sustainable Cities and Society 76, 103492. https://doi.org/10.1016/j.scs.2021.103492.
- Ashcroft, M. (2022). Inter relationships between the United Nations Sustainable Development Goals within OECD Countries.
- Aula V and Bowles J (2023) Stepping back from data and AI for good current trends and ways forward. Big Data & Society 10(1), 205395172311739. https://doi.org/10.1177/20539517231173901.
- **Awad M and Zaid-Alkelani M** (2019) Prediction of water demand using artificial neural networks models and statistical model [place: Hong Kong Publisher: Modern education and computer science press]. *International Journal of Intelligent Systems and Applications* 10(9), 40. https://doi.org/10.5815/ijisa.2019.09.05.
- Barbieri E, Pollio C and Prota F (2020) The impacts of spatially targeted programmes: Evidence from Guangdong. *Regional Studies* 54(3), 415–428. https://doi.org/10.1080/00343404.2019.1635688.
- Batas Bjelić I and Rajaković N (2015) Simulation-based optim of sustainable national energy systems. Energy 91, 1087–1098. https://doi.org/10.1016/j.energy.2015.09.006.
- Berryhill J, Heang KK, Clogher R and McBride K (2019). Hello, world: Artificial intelligence and its use in the public sector (OECD Working Papers on Public Governance No. 36) (Series: OECD Working Papers on Public Governance Volume: 36). https://doi.org/10.1787/726fd39d-en
- Besinovic N, De Donato L, Flammini F, Goverde RMP, Lin Z, Liu R, Marrone S, Nardone R, Tang T and Vittorini V (2022) Artificial intelligence in railway transport: Taxonomy, regulations, and applications. *IEEE Transactions on Intelligent Transportation Systems* 23(9), 14011–14024. https://doi.org/10.1109/TITS.2021.3131637.
- Beswick J and Krier SA (2020). A guide to using AI in the public sector.
- Birkland TA (2016) An Introduction to the Policy Process: Theories, Concepts, and Models of Public Policy Making (Fourth). New York, NY: Routledge.
- **Bjola C** (2022) AI for development: Implications for theory and practice. *Oxford Development Studies* 50(1), 78–90. https://doi.org/10.1080/13600818.2021.1960960.
- Blazquez D and Domenech J (2018) Big data sources and methods for social and economic analyses. Technological Forecasting and Social Change 130, 99–113. https://doi.org/10.1016/j.techfore.2017.07.027.
- Blind PK (2020). How Relevant is Governance to Financing for Development and Partnerships? Interlinking SDG16 and SDG17 at the Target Level (UN Department of Economic and Social Affairs (DESA) Working Papers No. 162) (Series: UN Department of Economic and Social Affairs (DESA) Working Papers Volume: 162). https://doi.org/10.18356/29bf37d1-en
- **Boland A, Cherry MG and Dickson R** (2017) *Doing a Systematic Review: A student's Guide*, 2nd Edition. London: SAGE Publications Ltd.
- Booth A (2016). Systematic Approaches to a Successful Literature Review (2nd edition). London: SAGE.
- Botequilha-Leito A and Daz-Varela E (2020) Performance based planning of complex urban social-ecological systems: The quest for sustainability through the promotion of resilience [Publisher: Elsevier ltd]. Sustainable Cities and Society 56, 102089. https://doi.org/10.1016/j.scs.2020.102089.
- Boubakar Z, Williams N, Diallo B and Lare Y (2022). Geo-temporal analysis of electricity consumption growth in togo [Journal Abbreviation: IEEE PES/IAS PowerAfrica, PowerAfrica]. IEEE PES/IAS PowerAfrica. https://doi.org/10.1109/PowerAfrica53997.2022.9905243
- Can K and Doratl N (2021) Predict and simulate sustainable urban growth by using GIS and MCE based CA. Case of Famagusta in Northern Cyprus. *Sustainability 13*(8), 4446. https://doi.org/10.3390/su13084446.
- Catanese AJ and Steiss AW (1970) Systemic Planning: Theory and Application. Lexington, Mass: Heath Lexington Books.
- Chen Y, Li X, Wang S, Liu X and Ai B (2013) Simulating urban form and energy consumption in the pearl river delta under different development strategies. Annals of the Association of American Geographers 103(6), 1567–1585. https://doi.org/ 10.1080/00045608.2012.740360.
- Chernov I, Dranko O, Guo M, Novikov D, Pan J and Raikov A (2023). Scenario Modelling of Country's Region Development with Artificial Intelligence Support. 2023 IEEE 12th International Conference on Communication Systems and Network Technologies (CSNT), pp. 653–660. https://doi.org/10.1109/CSNT57126.2023.10134656
- Cintas C, Akinwande V, Raghavendra R, Tadesse G, Walcott-Bryant A, Wayua C, Makumbi F, Wanyenze R and Weldemariam K (2021) Data-driven sequential uptake pattern discovery for family planning studies. *Annual Symposium proceedings*. AMIA Symposium 2021, 324–333.
- Clemens MA, Kenny CJ and Moss TJ (2007) The trouble with the MDGs: Confronting expectations of aid and development success. *World Development 35*(5), 735–751. https://doi.org/10.1016/j.worlddev.2006.08.003.
- Cui W, Zhuo X. D and Hua W (2013). The research on the BP-neural-network-based pre-warning system for the sustainable forestry economic development Applied Mechanics and Materials, 373–375, 1164. https://doi.org/10.4028/www.scientific.net/ AMM.373-375.1164
- Dale R (2004). Development Planning: Concepts and Tools for Planners, Managers and Facilitators. London: Zed Books.

- Danielsson J (2022). Ideas matter: Risk and uncertainty. In *The Illusion of Control: Why Financial Crises Happen, and What we Can (and Can't) Do about it* (p. 288). New Haven: Yale University Press.
- Dastour H and Hassan QK (2023) A comparison of deep transfer learning methods for land use and land cover classification. Sustainability 15(10), 7854. https://doi.org/10.3390/su15107854.
- **De Jong JC** (2020) AI (appreciative inquiry) + AI (artificial intelligence) = SFL (sustainable future leadership). *AI Practitioner* 22(1), 45–50. https://doi.org/10.12781/978-1-907549-42-7-7.
- **Dong L and Liu Y** (2023) Frontiers of policy and governance research in a smart city and artificial intelligence: An advanced review based on natural language processing. *Frontiers in Sustainable Cities 5*. https://doi.org/10.3389/frsc.2023.1199041.
- Dwivedi YK, Hughes L, Ismagilova E, Aarts G, Coombs C, Crick T, Duan Y, Dwivedi R, Edwards J, Eirug A, Galanos V, Ilavarasan PV, Janssen M, Jones P, Kar AK, Kizgin H, Kronemann B, Lal B, Lucini B, ... Williams MD (2021) Artificial intelligence (AI): Multidisciplinary perspectives on emerging challenges, opportunities, and agenda for research, practice and policy. *International Journal of Information Management* 57, 101994. https://doi.org/10.1016/j.ijinfomgt.2019.08.002.
- El-Ali AC, Padilla A, Bucher A, Kirkland J, Heintz M and Kunaratnam Y (2022) Research capacity strengthening: Lessons From UK-Funded Initiatives in Low- and Middle-income Countries. Available at https://www.ukcdr.org.uk/wp-content/uploads/2022/08/02069-UKCDRRCS-Report_Aug22_Final.pdf (accessed 21 November 2024)
- Elavarasan R, Pugazhendhi R, Shafiullah G, Irfan M and Anvari-Moghaddam A (2021) A hover view over effectual approaches on pandemic management for sustainable cities the endowment of prospective technologies with revitalization strategies. Sustainable Cities and Society 68. https://doi.org/10.1016/j.scs.2021.102789.
- Engin, Z (2024). Frontier AI: Double-edged sword for public sector. Available at https://www.jrf.org.uk/ai-for-public-good/frontier-ai-double-edged-sword-for-public-sector (accessed 2 November 2024)
- Espada R, Apan A and McDougall K (2014) Spatial modelling of natural disaster risk reduction policies with markov decision processes. *Applied Geography 53*, 284–298. https://doi.org/10.1016/j.apgeog.2014.06.021.
- Eyben R, Lister S and Dickinson B (2004) Why and how to aid "Middle Income Countries". Inst. of Development Studies.
- Faisal K, Alomari D, Alasmari H, Alghamdi H and Saeedi K (2021) Life expectancy estimation based on machine learning and structured predictors ACM International Conference Proceeding Series, 1–8. https://doi.org/10.1145/3503047.3503122
- Fan G, Peng W, Sun S and Li P (2015) A research on national sustainability evaluation model. In Yingying S, Guiran C and Zhen L (eds), Proceedings of the International Conference on Logistics, Engineering, Management and Computer Science, Shenyang: Atlantis Press, pp. 524–529.
- Fengchun M, Wayne H, Huang R, Zhang H and UNESCO (2021) AI and Education: A Guidance for Policymakers [Google-Books-ID: yyE7EAAAQBAJ]. UNESCO Publishing.
- Feriani A and Hossain E (2021) Single and multi-agent deep reinforcement learning for AI-enabled wireless networks: Atutorial. *IEEE Communications Surveys & Tutorials 23*(2), 1226–1252. https://doi.org/10.1109/COMST.2021.3063822.
- Fernandez-Cortez V, Valle-Cruz D and Gil-Garcia JR (2020) Can artificial intelligence help optimize the public budgeting process? lessons about smartness and public value from the mexican federal government, pp. 312–315. https://doi.org/10.1109/ ICEDEG48599.2020.9096745
- Friedmann J (1987) Planning in the Public Domain: From Knowledge to Action. Princeton: Princeton University Press.
- Galsurkar J, Singh M, Wu L, Vempaty A, Sushkov M, Iyer D, Kapto S, Varshney K and AAAI (2018) Assessing national development plans for alignment with sustainable development goals via semantic search, pp. 7753–7758.
- Gao K, Liu T, Hu B, Hao M and Zhang Y (2022) Establishment of economic forecasting model of high-tech industry based on genetic optimization neural network. Computational Intelligence and Neuroscience 2022, 1–10. https://doi.org/10.1155/2022/ 2128370.
- Gaur S and Singh R (2023) A comprehensive review on land use/land cover (LULC) change modeling for urban development: Current status and future prospects. Sustainability 15(2), 903. https://doi.org/10.3390/su15020903.
- Geetha S, Deepalakshmi P and Pande S (2019) Managing crop for indian farming using IOT. 2019 IEEE International Conference on Clean Energy and Energy Efficient Electronics Circuit for Sustainable Development (INCCES), pp. 1–5. https://doi.org/10.1109/INCCES47820.2019.9167699
- Goolsbee AD (2018). Public policy in an AI economy.
- Goralski MA and Tan TK (2020) Artificial intelligence and sustainable development. *The International Journal of Management Education 18*(1), 100330. https://doi.org/10.1016/j.ijme.2019.100330.
- Grames EM, Stillman AN, Tingley MW and Elphick CS (2019). An automated approach to identifying search terms for systematic reviews using keyword co-occurrence networks (R. Freckleton, Ed.). Methods in Ecology and Evolution, 10(10), 1645–1654. https://doi.org/10.1111/2041-210X.13268
- Grover A, Lall SV and Maloney WF (2022) Revisiting Spatially Targeted Policies for Regional Development. Washington, DC: World Bank Publications.
- Guariso D, Castaeda G and Guerrero O (2023) Budgeting for SDGs: Quantitative methods to assess the potential impacts of public expenditure. *Development Engineering 8*, 100113. https://doi.org/10.1016/j.deveng.2023.100113.
- Guariso D, Guerrero OA and Castaeda G (2023) Automatic SDG Budget Tagging: Building Public Financial Management Capacity through Natural Language Processing. Cambridge: Cambridge University Press. Data & Policy, p. 5. https://doi.org/10.1017/dap.2023.28.

- Guerlain S, Brown D and Mastrangelo C (2000) Intelligent decision support systems. In SMC 2000 Conference Proceedings. 2000 IEEE International Conference on Systems, Man and Cybernetics. 'Cybernetics Evolving to Systems, Humans, Organizations, and their Complex Interactions' (Cat. No.00CH37166), 3, 1934–1938. https://doi.org/10.1109/ICSMC.2000.886396
- Guerrero OA, Guariso D and Castañeda G (2023) Aid effectiveness in sustainable development: A multidimensional approach. World Development 168, 106256. https://doi.org/10.1016/j.worlddev.2023.106256.
- Haddaway NR, Page MJ, Pritchard CC and McGuinness LA (2022) PRISMA2020: An r package and shiny app for producing PRISMA 2020-compliant flow diagrams, with interactivity for optimised digital transparency and open synthesis. Campbell Systematic Reviews 18(2), e1230. https://doi.org/10.1002/cl2.1230.
- Hanoon S, Abdullah A, Shafri H and Wayayok A (2022) Using scenario modelling for adapting to urbanization and water scarcity: Towards a sustainable city in semi-arid areas [Publisher: International University of Sarajevo]. Periodicals of Engineering and Natural Sciences 10(1), 518–532. https://doi.org/10.21533/pen.v10i1.2552.
- Hatcha T (2022) Exploitation of MaaS data for city planning. IEEE International Conference on Intelligent Transportation Engineering, 20–24. https://doi.org/10.1109/ICITE56321.2022.10101409.
- Heffernan C and Yu J (2010) ICTs and decision making: Findings from the poverty assessor. *Development in Practice* 20(2), 287–296. https://doi.org/10.1080/09614520903566491.
- Higgins JPT, Altman DG, Gotzsche PC, Juni P, Moher D, Oxman AD, Savovic J, Schulz KF, Weeks L, Sterne JAC and Cochrane Bias Methods Group, & Cochrane Statistical Methods Group (2011) The Cochrane Collaboration's tool for assessing risk of bias in randomised trials. BMJ 343(oct18 2), d5928–d5928. https://doi.org/10.1136/bmj.d5928.
- Higgins TL and Duane TP (2008) Incorporating complex adaptive systems theory into strategic planning: The Sierra Nevada conservancy. Journal of Environmental Planning and Management 51(1), 141–162. https://doi.org/10.1080/09640560701712291.
- Hinova I, Baeva S and Popov S (2020). A brief overview of the some forecasting methods in energetics. 2020 III International Conference on High Technology for Sustainable Development (HiTech), pp. 1–5. https://doi.org/10.1109/HiTech51434. 2020.9363975
- Hofer M, Sako TM, Jr, Addawe M, Bulan, Durante RL and Martillan M (2020) Applying Artificial Intelligence on Satellite Imagery to Compile Granular Poverty Statistics. Manila: Asian Development Bank. https://doi.org/10.22617/WPS200432-2.
- Holzinger A, Kieseberg P, Tjoa AM and Weippl E (2021) Machine Learning and Knowledge Extraction: 5th IFIP TC 5, TC 12, WG 8.4, WG 8.9, WG 12.9 International Cross-Domain Conference, CD-MAKE 2021, Virtual Event, August 17–20, 2021, Proceedings, Vol. 12844. Springer International Publishing. https://doi.org/10.1007/978-3-030-84060-0.
- **Hopgood AA** (2016) *Intelligent Systems for Engineers and Scientists*, 3rd Edn. Boca Raton: CRC Press Available at https://learning.oreilly.com/library/view/intelligent-systems-for/9781439865965/ (accessed 16 November 2024).
- Huang H, Chen K, Zhang H and Ren L (2023) Planning and coordinated response mechanism of economic and ecological services in urban expansion. *Economic Research-Ekonomska Istrazivanja 36*(1), 2400–2420. https://doi.org/10.1080/ 1331677X.2022.2097112.
- Hudson B, Hunter D and Peckham S (2019) Policy failure and the policy-implementation gap: Can policy support programs help? Policy Design and Practice 2(1), 1–14. https://doi.org/10.1080/25741292.2018.1540378.
- **Iqbal JD and Biller-Andorno N** (2022) The regulatory gap in digital health and alternative pathways to bridge it. *Health Policy and Technology 11*(3), 100663. https://doi.org/10.1016/j.hlpt.2022.100663.
- Jansen, S (2018). Hands-On Machine Learning for Algorithmic Trading. Birmingham: Packt Publishing. Available at https://learning.oreilly.com/library/view/hands-on-machine-learning/9781789346411/dcaad3d7-6327-4779-be9ab844bb3d8432.
 xhtml (accessed 15 November 2024)
- Janssen M and Helbig N (2018) Innovating and changing the policy-cycle: Policy-makers be prepared! *Government Information Quarterly* 35(4), S99–S105. https://doi.org/10.1016/j.giq.2015.11.009.
- Jiang K (2018) Transition scenarios of power generation in China under global 2 c and 1.5 c targets. Global Energy Interconnection 1(4).
- Jimenez A, Vilchez F, Delgado M, Benavente F and Gonzalez O (2022) Future urban growth scenarios and ecosystem services valuation in the Tepic-xalisco metropolitan area, Mexico. One Ecosystem 7, e84518. https://doi.org/10.3897/oneeco.7.e84518.
- Jimenez-Lopez F-R, Ruge-Ruge I-A and Jimenez-Lopez A-F (2021). Deep learning techniques applied to predict the irrigation prescription for potato crops in boyac. CHILEAN Conference on Electrical, Electronics Engineering, Information and Communication Technologies. https://doi.org/10.1109/CHILECON54041.2021.9703064
- Jurgilevich A, Rsnen A and Juhola S (2021) Assessing the dynamics of urban vulnerability to climate change: Case of Helsinki, Finland. Environmental Science and Policy 125, 32–43. https://doi.org/10.1016/j.envsci.2021.08.002.
- Kaczmarek I, Iwaniak A, Wietlicka A, Piwowarczyk M and Nadolny A (2022) A machine learning approach for integration of spatial development plans based on natural language processing [Publisher: Elsevier ltd]. Sustainable Cities and Society 76, 103479. https://doi.org/10.1016/j.scs.2021.103479.
- Kaczorek M and Jacyna M (2022) FUZZY logic as a decision-making support tool in planning transport development. Archives of Transport 61(1), 51–70. https://doi.org/10.5604/01.3001.0015.8154.
- Koko AF, Wu Y, Ghali AA, Hamed R and Alabsi AAN (2020) Monitoring and predicting spatio-temporal land use/land cover changes in Zaria city, Nigeria, through an integrated cellular automata and markov chain model (CA-markov) [place: Basel Publisher: MDPI AG]. Sustainability 12(24), 10452. https://doi.org/10.3390/su122410452.
- Kothari U and Minogue M (2002) Development Theory and Practice: Critical Perspectives. Basingstoke: Macmillan Publishers Ltd.

- Koumetio Tekouabou S, Diop E, Azmi R, Jaligot R and Chenal J (2022) Reviewing the application of machine learning methods to model urban form indicators in planning decision support systems: Potential, issues and challenges [Publisher: King Saud bin Abdulaziz university]. Journal of King Saud University Computer and Information Sciences 34(8), 5943–5967. https://doi.org/10.1016/j.jksuci.2021.08.007.
- Kremmydas D, Athanasiadis IN and Rozakis S (2018) A review of agent based modeling for agricultural policy evaluation. Agricultural Systems 164, 95–106. https://doi.org/10.1016/j.agsy.2018.03.010.
- Kumar MA, Ashokkumar C, Niranjana R, Saravanan K, Sundararajan S and Narayanan KL (2023). EcoGuard: Uniting IoT and AI to secure forests and combat climate change in real-time. 2023 4th International Conference on Smart Electronics and Communication (ICOSEC), pp. 480–487. https://doi.org/10.1109/ICOSEC58147.2023.10276080
- Kumari GV, Chapa BP, Chaitanya NK, Mahajan RG and Shahakar M (2024) Introduction to data-driven intelligent systems. In *Data-Driven Systems and Intelligent Applications*. Boca Raton: CRC Press, 1–18.
- Li W, Zhang F, Pan L and Li Z (2023) Scenario analysis of carbon emission trajectory on energy system transition model: A case study of Sichuan province. *Energy Strategy Reviews 45*, 101015. https://doi.org/10.1016/j.esr.2022.101015.
- Li X, Li Y, Jia T, Zhou L and Hijazi IH (2022) The six dimensions of built environment on urban vitality: Fusion evidence from multi-source data. *Cities 121*, 1. https://doi.org/10.1016/j.cities.2021.103482.
- Liberati A, Altman DG, Tetzlaff J, Mulrow C, Gøtzsche PC, Ioannidis JPA, Clarke M, Devereaux PJ, Kleijnen J and Moher D (2009) The PRISMA statement for reporting systematic reviews and meta-analyses of studies that evaluate health care interventions: Explanation and elaboration. *PLoS Medicine* 6(7), e1000100. https://doi.org/10.1371/journal.pmed.1000100.
- Lio C (2022). Methodological guide on the use of mobile phone data: Migration statistics introduction. Available at https://unstats. un.org/wiki/display/MPDMS/Introduction (30 January 2024)
- Liu Q, Liu Z, Xu W, Tang Q, Zhou Z and Pham DT (2019) Human-robot collaboration in disassembly for sustainable manufacturing. *International Journal of Production Research* 57(12), 4027–4044. https://doi.org/10.1080/00207543.2019. 1578906.
- Lubchenco J, Cerny-Chipman EB, Reimer JN and Levin SA (2016) The right incentives enable ocean sustainability successes and provide hope for the future. Proceedings of the National Academy of Sciences of the United States of America 113(51), 14507. https://doi.org/10.1073/pnas.1604982113.
- Mack RP (1971) Planning on Uncertainty: Decision Making in Business and Government Administration. Wisconsin: Wiley-Interscience.
- Mallick S (2021) Prediction-adaptation-resilience (PAR) approach- a new pathway towards future resilience and sustainable development of urban landscape. *Geography and Sustainability* 2(2), 127–133. https://doi.org/10.1016/j.geosus.2021.06.002.
- Mallick S, Das P, Maity B, Rudra S, Pramanik M, Pradhan B and Sahana M (2021) Understanding future urban growth, urban resilience and sustainable development of small cities using prediction-adaptation-resilience (PAR) approach *Sustainable Cities and Society*, 74, 103196. https://doi.org/10.1016/j.scs.2021.103196.
- Marchau VAWJ, Walker WE, Bloemen PJTM and Popper SW (2019) Decision Making under Deep Uncertainty: From Theory to Practice. Cham: Springer International Publishing. https://doi.org/10.1007/978-3-030-05252-2.
- Margetts H (2022) Rethinking AI for good governance. Daedalus 151(2), 360–371. https://doi.org/10.1162/daed_a_01922.
- Mashaba-Munghemezulu Z, Chirima GJ and Munghemezulu C (2021) Mapping smallholder maize farms using multitemporal sentinel-1 data in support of the sustainable development goals. *Remote Sensing 13*(9), 1666. https://doi.org/10.3390/rs13091666.
- McGregor S, Henderson KJ and Kaldor JM (2014). How are Health Research priorities set in low and middle income countries? A systematic review of published reports. *PLoS One*, 9(10), e108787. https://doi.org/10.1371/journal.pone.0108787
- Mersha AN, Masih I, de Fraiture C, Wenninger J and Alamirew T (2018) Evaluating the impacts of IWRM policy actions on demand satisfaction and downstream water availability in the upper awash basin, Ethiopia. Water 10(7), 892. https://doi. org/10.3390/w10070892.
- Milano M, O'Sullivan B and Gavanelli M (2014) Sustainable policy making: A strategic challenge for artificial intelligence. AI Magazine 35(3), 22–35. https://doi.org/10.1609/aimag.v35i3.2534.
- Moghadam H and Helbich M (2013) Spatiotemporal urbanization processes in the megacity of Mumbai, India: A markov chains-cellular automata urban growth model. *Applied Geography* 40, 140–149. https://doi.org/10.1016/j.apgeog.2013.01.009.
- Moghimi M and Beheshtinia MA (2021) Optimization of delay time and environmental pollution in scheduling of production and transportation system: A novel multi-society genetic algorithm approach: MRN. *Management Research Review 44*(10), 1427–1453. https://doi.org/10.1108/MRR-04-2020-0203.
- Moher D, Shamseer L, Clarke M, Ghersi D, Liberati A, Petticrew M, Shekelle P and Stewart LA (2015) Preferred reporting items for systematic review and meta-analysis protocols (PRISMA-P) 2015 statement. Systematic Reviews 4(1), 1. https://doi. org/10.1186/2046-4053-4-1.
- Moniz T, McLeod A and Vindrola-Padros C (2023) How is Artificial Intelligence Governed in Australia, France, Italy and Singapore? Rapid Evidence Assessment.
- Mubea K, Goetzke R and Menz G (2014) Applying cellular automata for simulating and assessing urban growth scenario based in Nairobi, Kenya. *International Journal of Advanced Computer Science and Applications* 5(2), 1–13. https://doi.org/10.14569/ IJACSA.2014.050201.

- Najjary Z, Saremi H, Biglarbegian M and Najari A (2016) Identification of deprivation degrees using two models of fuzzyclustering and fuzzy logic based on regional indices: A case study of Fars province. Cities 58, 115–123. https://doi.org/ 10.1016/j.cities.2016.05.013.
- Newstead T, Eager B and Wilson S (2023) How AI can perpetuate or help mitigate gender bias in leadership. *Organizational Dynamics* 52(4), 100998. https://doi.org/10.1016/j.orgdyn.2023.100998.
- **Nutkiewicz AI** (2021). Integrating physical and data-driven perspectives on building energy performance: A tale of two cities [Doctoral dissertation].
- Olowolaju J and Livani H (2022) Comparison of machine learning models for week-ahead load forecasting in short-term power system planning. *North American Power Symptoms*, 1–6. https://doi.org/10.1109/NAPS56150.2022.10012181.
- Omarzadeh D, Pourmoradian S, Feizizadeh B, Khallaghi H, Sharifi A and Kamran KV (2022) A GISbased multiple ecotourism sustainability assessment of West Azerbaijan province, Iran. *Journal of Environmental Planning and Management* 65(3), 490–513. https://doi.org/10.1080/09640568.2021.1887827.
- Onur A and Tezer A (2015) Ecosystem services based spatial planning decision making for adaptation to climate changes [Publisher: Elsevier ltd]. *Habitat International* 47, 267–278. https://doi.org/10.1016/j.habitatint.2015.01.008.
- Oyedotun TDT and Moonsammy S (2021) Linking national policies to beneficiaries: Geospatial and statistical focus to waste and sanitation planning. *Environmental Challenges 4*, 100142. https://doi.org/10.1016/j.envc.2021.100142.
- Ozdemir A, Bulu K and Zor K (2022) Medium- to long-term nickel price forecasting using LSTM and GRU networks. *Resources Policy* 78. https://doi.org/10.1016/j.resourpol.2022.102906.
- Patel R (2020). Common policy problems and what researchers can do about them [Impact of social sciences]. Available at https://blogs.lse.ac.uk/impactofsocialsciences/2020/10/29/common-policychallenges-and-what-researchers-can-do-about-them/ (accessed 1 December 2023)
- Pautasso E, Osella M and Caroleo B (2019) Addressing the sustainability issue in smart cities: A comprehensive model for evaluating the impacts of electric vehicle diffusion. Systems 7(2). https://doi.org/10.3390/systems7020029.
- Petropoulos F, Apiletti D, Assimakopoulos V, Babai MZ, Barrow DK, Ben Taieb S, Bergmeir C, Bessa RJ, Bijak J, Boylan JE, Browell J, Carnevale C, Castle JL, Cirillo P, Clements MP, Cordeiro C, Cyrino Oliveira FL, De Baets S, Dokumentov A, ... Ziel F (2022) Forecasting: Theory and practice. *International Journal of Forecasting 38*(3), 705–871. https://doi.org/10.1016/j.ijforecast.2021.11.001.
- Petticrew M (2006) Systematic Reviews in the Social Sciences: A Practical Guide. Oxford: Blackwell.
- Pieterse JN (2010) Development Theory, Second Edition. Nottingham: SAGE.
- Ramezani M, Takian A, Bakhtiari A, Rabiee HR, Ghazanfari S and Mostafavi H (2023) The application of artificial intelligence in health policy: A scoping review. BMC Health Services Research 23(1), 1416. https://doi.org/10.1186/s12913-023-10462-2.
- Rauf M, Guan Z, Sarfraz S, Mumtaz J, Shehab E, Jahanzaib M and Hanif M (2020) A smart algorithm for multi-criteria optimization of model sequencing problem in assembly lines. *Robotics and Computer-Integrated Manufacturing 61*, 101844. https://doi.org/10.1016/j.rcim.2019.101844.
- Raungratanaamporn I-S, Iamtrakul P, Klaylee J and Sornlertlumvanich V (2022) Spatial configuration of carbon emission in suburban area based on trend analysis: A case study of pathumthani province. *International Conference and Utility Exhibition on Energy, Environment and Climate Change*. https://doi.org/10.1109/ICUE55325.2022.10113513
- Razghonov S, Lesnikova I, Kuznetsov V, Kuzmenko A, Khalipova N, Chernikov D, Zvonarova O, Prokhorchenko H, Horulia M and Bekh P (2023) Building models to optimize vehicle downtime in multimodal transportation. *Eastern-European Journal of Enterprise Technologies 3*(3), 68–76. https://doi.org/10.15587/1729-4061.2023.283172.
- Russell S and Norvig P (2016) Artificial Intelligence: A Modern Approach, 3rd Edn. Boston: Pearson.
- Salvador-Oliván JA, Marco-Cuenca G and Arquero-Avilés R (2019) Errors in search strategies used in systematic reviews and their effects on information retrieval. *Journal of the Medical Library Association* 107(2), 210–221. https://doi.org/10.5195/jmla.2019.567.
- Knez S, Štrbac S and Podbregar I (2022) Climate change in the western balkans and EU green deal: Status, mitigation and challenges. Energy, Sustainability and Society 12(1), 1–14. https://doi.org/10.1186/s13705-021-00328-y.
- Seddon P (2023). AI chatbots do work of civil servants in productivity trial. BBC News. Available at https://www.bbc.com/news/uk-politics-66810006 (accessed 22 January 2024)
- Shaheen N, Shaheen A, Ramadan A, Hefnawy MT, Ramadan A, Ibrahim IA, Hassanein ME, Ashour ME and Flouty O (2023) Appraising systematic reviews: A comprehensive guide to ensuring validity and reliability. Frontiers in Research Metrics and Analytics 8, 1268045. https://doi.org/10.3389/frma.2023.1268045.
- Shaier S (2022). ML algorithms: One SD () [Medium]. Available at https://medium.com/@Shaier/ml-algorithms-one-sd-%CF% 83-74bcb28fafb6 (accessed 30 September 2023)
- Shi G, Shan J, Ding L, Ye P, Yang L and Jiang N (2019) Urban road network expansion and its driving variables: A case study of Nanjing city [place: Basel Publisher: MDPI AG]. International Journal of Environmental Research and Public Health 16(13), 2318. https://doi.org/10.3390/jierph16132318.
- Shroff G (2015) The Intelligent Web: Search, Smart Algorithms, and Big Data. Oxford University Press.
- Simonofski A, Fink J and Burnay C (2021). Supporting policy-making with social media and e-participation platforms data: A policy analytics framework. Available at https://www.sciencedirect.com/science/article/abs/pii/S0740624X21000265 (accessed 4 December 2023)

- Sinanan J and McNamara T (2021) Great AI divides? Automated decision-making technologies and dreams of development. Continuum 35(5), 747–760. https://doi.org/10.1080/10304312.2021.1983257.
- Slave A, Ioj I-C, Hossu C-A, Grdinaru S, Petrior A-I and Hersperger A (2023) Assessing public opinion using self-organizing maps. Lessons from urban planning in Romania. *Landscape and Urban Planning 231*, 104641. https://doi.org/10.1016/j.land-urbplan.2022.104641.
- Son T, Weedon Z, Yigitcanlar T, Sanchez T, Corchado J and Mehmood R (2023) Algorithmic urban planning for smart and sustainable development: Systematic review of the literature. Sustainable Cities and Society 94, 104562. https://doi.org/10.1016/j.scs.2023.104562.
- Souza J, Morgado P, Costa E and Vianna L (2023) Predictive scenarios of LULC changes supporting public policies: The case of chapee river ecological corridor, Santa Catarina/Brazil. Land 12(1), 181. https://doi.org/10.3390/land12010181.
- Spalding M, Longley-Wood K, McNulty V, Constantine S, Acosta-Morel M, Anthony V, Cole A, Hall G, Nickel B, Schill S, Schuhmann P and Tanner D (2023) Nature dependent tourism combining big data and local knowledge. *Journal of Environmental Management* 337, 117696. https://doi.org/10.1016/j.jenvman.2023.117696.
- Stacey K (2023). UK officials use AI to decide on issues from benefits to marriage licences. The Guardian. Available at https://www.theguardian.com/technology/2023/oct/23/uk-officials-use-ai-to-decide-on-issues-frombenefits-to-marriage-licences (accessed 22 January 2024)
- Stoffer R, Ivanova A and Korthorst T (2009) Smart algorithms and smart design tools. Mikroniek 5, 21–25.
- Streeten P (1976) Development planning: Problems and possible solutions. Foreign Trade Review 11(1), 21–42. https://doi.org/10.1177/0015732515760102.
- Sumner A and Tribe M (2008) International development studies: Theories and methods in research and practice. London: SAGE Publications Ltd
- Sun B, Liu X, Xu Z-D and Xu D (2022) Temperature data-driven fire source estimation algorithm of the underground pipe gallery. *International Journal of Thermal Sciences 171*, 107247. https://doi.org/10.1016/j.ijthermalsci.2021.107247.
- **Tafula JE, Justo CD, Moura P, Mendes J and Soares A** (2023) Multicriteria decision-making approach for optimum site selection for off-grid solar photovoltaic microgrids in Mozambique. *Energies 16*(6), 2894. https://doi.org/10.3390/en16062894.
- Thissen WAH and Walker WE (2013) Public Policy Analysis: New Developments, Vol. 179. Springer US. https://doi.org/10.1007/978-1-4614-4602-6.
- Thitawadee S and Yoshihisa M (2018) Urban growth prediction of special economic development zone in Mae Sot district, Thailand. *Engineering Journal* 22(3), 269–277. https://doi.org/10.4186/ej.2018.22.3.269.
- UN (2015) The Millenium Development Goals Report 2015. New York: United Nations https://www.un.org/millenniumgoals/ 2015_MDG_Report/pdf/MDG%202015%20rev%20(July%201).pdf.
- UN. (2023). The 17 Goals Sustainable Development. Available at https://sdgs.un.org/goals (accessed 1 October 2023)
- United Nations Department of Economic and Social Affairs. (2023). The Sustainable Development Goals Report 2023: Special Edition. United Nations. https://doi.org/10.18356/9789210024914
- Uwizera D, Ruranga C and McSharry P (2022) Classifying economic areas for urban planning using deep learning and satellite imagery in East Africa. SAIEE Africa Research Journal 113(4), 138–151. https://doi.org/10.23919/SAIEE.2022.9945864.
- Valle-Cruz D, Criado JI, Sandoval-Almazn R and Ruvalcaba-Gomez EA (2020) Assessing the public policy-cycle framework in the age of artificial intelligence: From agenda-setting to policy evaluation. Government Information Quarterly 37(4), 101509. https://doi.org/10.1016/j.giq.2020.101509.
- Valle-Cruz D, García-Contreras R and Gil-Garcia JR (2024) Exploring the negative impacts of artificial intelligence in government: The dark side of intelligent algorithms and cognitive machines. *International Review of Administrative Sciences* 90(2), 353–368. https://doi.org/10.1177/00208523231187051.
- Valle-Cruz D, Gil-Garcia JR and Fernandez-Cortez V (2020). Towards smarter public budgeting? understanding the potential of artificial intelligence techniques to support decision making in government, pp. 232–242. https://doi.org/10.1145/3396956. 3396995
- Valle-Cruz D, Gil-Garcia JR and Sandoval-Almazan R (2024). Artificial intelligence algorithms and applications in the public sector: A systematic literature review based on the PRISMA approach. In Y. Charalabidis, R. Medaglia and C. Van Noordt (Eds.), Research Handbook on Public Management and Artificial Intelligence (pp. 8–26). Edward Elgar Publishing. https://doi.org/10.4337/9781802207347.00010
- van der Loo MP (2014) The stringdist package for approximate string matching. *The R Journal 6*(1), 111. https://doi.org/10.32614/RJ-2014-011.
- Vermeulen LC (2018). Cryptosporidium in rivers of the world: The GloWPa-crypto model [Doctoral dissertation, Wageningen University]. https://doi.org/10.18174/426782
- Vinuesa R, Azizpour H, Leite I, Balaam M, Dignum V, Domisch S, Fellnder A, Langhans SD, Tegmark M and Fuso Nerini F (2020) The role of artificial intelligence in achieving the sustainable development goals. *Nature Communications 11*(1), 233. https://doi.org/10.1038/s41467-019-14108-y.
- Wang P, Li R, Liu D and Wu Y (2022) Dynamic characteristics and responses of ecosystem services under land use/land cover change scenarios in the Huangshui river basin, China. *Ecological Indicators* 144, 109539. https://doi.org/10.1016/j.ecolind. 2022.109539.

- Wang X, Mazumder R, Salarieh B, Salman A, Shafieezadeh A and Li Y (2022) Machine learning for risk and resilience assessment in structural engineering: Progress and future trends. *Journal of Structural Engineering 148*(8), 03122003. https://doi. org/10.1061/(ASCE)ST.1943-541X.0003392.
- Ward MO, Grinstein G and Keim D (2010) Interactive Data Visualization: Foundations, Techniques, and Applications, 1st Edn. Taylor & Francis Group.
- Weber I, Imran M, Ofli F, Mrad F, Colville J, Fathallah M, Chaker A and Ahmed WS (2021) Non-traditional data sources: Providing insights into sustainable development. Communications of the ACM 64(4), 88–95. https://doi.org/10.1145/3447739.
- WirjoA, Calizo Jr. S, Vasquez GN and San Andres EA (2022). Artificial intelligence in economic policymaking. Asia-Pacific Economic Cooperation (APEC), pp. 52 Available at https://www.apec.org/docs/defaultsource/publications/2022/11/artificial-intelligence-in-economic-policymaking/222_psu_artificial-intelligence-ineconomic-policymaking.pdf?sfvrsn=341777ad_2 (accessed 2 December 2023)
- Xie H, Zhu Z and He Y (2022) Regulation simulation of land-use ecological security, based on a CA model and GIS: A case-study in xingguo county, China. *Land Degradation & Development 33*(10), 1564–1578. https://doi.org/10.1002/ldr.4197.
- Yang D, Luan W, Li Y, Zhang Z and Tian C (2023) Multi-scenario simulation of land use and land cover based on shared socioeconomic pathways: The case of coastal special economic zones in China. *Journal of Environmental Management 335*, 117536. https://doi.org/10.1016/j.jenvman.2023.117536.
- Yang D, Luan W, Yang J, Xue B, Zhang X, Wang H and Pian F (2022) The contribution of data-driven poverty alleviation funds in achieving mid-21st-century multidimensional poverty alleviation planning. *Humanities & Social Sciences Communications*, 9(1), 179. https://doi.org/10.1057/s41599-022-01180-x
- Zafarullah H and Huque AS (2021) Handbook of Development Policy. Edward Elgar Publishing Available at https://www.elgaronline.com/display/edcoll/9781839100864/9781839100864.xml (accessed 20 March 2023).
- Zheng S, Trott A, Srinivasa S, Parkes DC and Socher R (2021) The AI economist: Optimal economic policy design via two-level deep reinforcement learning. Available at http://arxiv.org/abs/2108.02755 (accessed 27 December 2023)
- Zheng Y, Su H, Ding J, Jin D and Li Y (2023) Road planning for slums via deep reinforcement learning. Available at http://arxiv.org/abs/2305.13060 (accessed 9 August 2023)
- Zhuang H, Liu X, Yan Y, Ou J, He J and Wu C (2021) Mapping multi-temporal population distribution in China from 1985 to 2010 using landsat images via deep learning [place: Basel Publisher: MDPI AG]. Remote Sensing 13(17), 3533. https://doi. org/10.3390/rs13173533.